# Lake Cushman Firewise Council Community Wildfire Protection Plan

January 2006

Prepared by
Lake Cushman Firewise Council
with assistance from the
Washington State Department of Natural Resources
and Mason County, Fire District 18

Approvals:	
Pat McElroy Executive Director of Regulatory Programs Washington Department of Natural Resources	Randy Acker South Puget Sound Region Manager Washington State Department of Natural Resources
washington Department of Natural Resources	washington State Department of Natural Resources
Lynda Ring Erickson Mason County Commissioner District 1	Tim Sheldon Mason County Commissioner District 2
Jayni Kamin Mason County Commissioner District 3	Doug Williamson, landowner Lake Cushman Firewise Council
Michael Mott Chief Fire District 18	James Mitchell, landowner Lake Cushman Firewise Council
Craig Haugen Mason County Fire Marshall	Bob Molesworth Mason County Fire Warden
Leonard Allott, landowner President Lake Cushman Firewise Council	James Davidson, landowner Secretary Lake Cushman Firewise Council

#### **Table of Contents**

- 1.0 Motivation
  - 1.1 Recent Fire History
  - 1.2 Past Fire History
  - 1.3 Changing Landscape
  - 1.4 Changing Climate
- 2.0 Area of Concern
  - 2.1 Lake Cushman Firewise Council
  - 2.2 Neighborhood Descriptions
    - 2.2.1 Lake Cushman divisions 1-19
    - 2.2.2 Lake Cushman East Side divisions
    - 2.2.3 Lake Cushman West Side divisions
    - 2.2.4 Lake Cushman Resort
    - 2.2.5 Sunrise Resort
    - 2.2.6 Proposed subdivisions
  - 2.3 Surrounding Environment and Large Tree Farm Neighbors
  - 2.4 Lake Cushman Firewise Council Defined Geographically
- 3.0 Firewise Community Assessment
- 4.0 Collaboration
- 5.0 Committees
  - 5.1 Emergency Response/Evacuation Plan
  - 5.2 Education and Public Relations Plan
  - 5.3 Fuel Reduction Plan
- 6.0 Conclusion

### **Appendices**

- Appendix 1 Participating Organizations
- Appendix 2 Knox Box
- Appendix 3 Skokomish Watershed
- Appendix 4 Harvesting Tress and/or Land Clearing
- Appendix 5 List of Contractors
- Appendix 6 Firewise Community Assessment Form
- Appendix 7 Olympic National Park

#### List of Maps

- Map 1: Topographic map of Lake Cushman community
- Map 2: Three-dimensional topographic map of Lake Cushman community

#### **List of Tables**

- Table 1: Summary of Lake Cushman Firewise Council Neighborhoods
- Table 2: Firewise Neighborhood Assessment Results
- Table 3: Lake Cushman Firewise Council list of Collaborators

#### 1.0 Motivation

The community that makes up the Lake Cushman Firewise Council has great spirit, resolve and willingness to take responsibility for the community's wildfire potential. This community is willing to take a proactive role in preventing fires.

#### 1.1 Recent Fire History

Powerline fire – October, 2005. This fire burned about a ¼ acre of brush and small conifer trees in the Tacoma Power transmission lines right of way. The cause was a broken power transmission line. Price Lake fire – October, 2004. This fire burned about 4 acres of fresh logging slash and downed timber on Washington Department of Natural Resource Trust land. The cause was faulty wiring on logging equipment operating in the area.

Carrol Point – June, 2005. This fire burned about ½ acre of brush and timberland along Highway 10l. The cause was a tree falling upon the overhead powerlines.

#### 1.2 Past Fire History

Olympic Complex Fires – October, 2002. These fires in the Clallam area of the Olympic Pensulia burned several hundred area of logging slash and timber. The cause was excaped slash burns during periods of strong east winds (see Climate 1.4 below).

Beaver Fire – September, 1985. This fire exhibited extreme fire behavior and burned several hundred acres on very steep ground and in heavy timber. The fire started in the Staircase Recreational area of the Olympic National Park. The cause was an illegal campfire during a period of extremely dry weather and low fuel moisture conditions.

#### 1.3 Changing Landscape

An argument could be made that logging related fires in this area are a thing of the past due to improved practices, careful regulations and changing land use. An argument could also be made that because of the changing nature of land ownership in this area and the greater density of people living here, the risk of fires is actually greater. Many wildfires are human caused, suggesting more fire prevention and education awareness programs are need. Fire occurrence is affected by the risks present, dry weather and the resulting low fuel moisture conditions. This is a matter of concern, and should be considered in this Community Wildfire Protection plan.

The character of the homes in the Lake Cushman Firewise Council area of concern are as varied as the land ownership objectives; there are homes valued at over one million dollars as well as simple trailer homes.

#### 1.4 Climate

A fire danger web page from <a href="http://www.wrh.noaa.gov/sew/fire/olm/eastwnds.htm">http://www.wrh.noaa.gov/sew/fire/olm/eastwnds.htm</a> provided the following information about fire danger in Western Washington.

"In western Washington, strong east winds have long been associated with high fire danger. Historically, some of the largest, most destructive wildfires in Western Washington were caused by strong east winds that fanned slash burns (intentionally set fires associated with land-clearing operations) into uncontrolled wildfires. While there are numerous synoptic weather patterns that can produce strong offshore flow, the ones most critical (in terms of high fire danger) occur in late summer and early fall at the end of our normal, summertime, drying cycle. When surface high-pressure systems are situated to the north and northeast of Washington, moderate to strong northeast to southwest pressure gradients develop across the state. When this condition exists, our normal, marine-type climate is interrupted by an invasion of a very dry and sometimes cool, continental air mass.

Strong east winds seldom occur in July or the first half of August in Western Washington. However, weak offshore flow during this period will block marine air from moving to the interior lowlands. The result is hot, dry weather over the interior lowlands, the Cascades, and the higher elevations of the Olympics, but coastal lowland areas remain rather cool with night and morning low clouds, partial afternoon clearing, and fairly high relative humidity.

In the late summer or early fall, surface high pressure systems moving southeast out of British Columbia can actually intensify as they reach the northern Rocky Mountains. In these cases, east to west pressure gradients actually increase across Western Washington over the period of several days. Warm

surface temperatures resulting from adiabatic, downslope warming off the Cascades will cause the California thermal trough to expand north along the Oregon-Washington coastline. When pressure gradients across the Cascades reach 8 millibars or more, east winds of 40-60 mph can be expected in east, windprone drainages or through terrain gaps in the Cascades and the Olympics. Afternoon temperatures along the coast will soar to nearly 100 degree while relative humidity drop to between 10 and 20 percent.

Synoptic patterns, which result in high fire danger across western Washington due to strong, offshore flow, can be broken into two main categories. The two synoptic patterns are 1) the Pacific High with post-frontal, east winds, and 2) the Northwest Canadian High with post-frontal, east winds. The main differences between the two categories are the source region of the surface high-pressure systems and the time of year each one occurs. The Pacific High pattern occurs most frequently in July while the Northwest Canadian high is most frequent from late August through mid-October. "

Synoptic - relating to or displaying conditions (as of the atmosphere or weather) as they exist simultaneously over a broad area

Adiabatic - occurring without loss or gain of heat < adiabatic expansion of a body of air>)

#### 2.0 Area of Concern

The area defined by the Lake Cushman Firewise Council is essentially one large, contiguous forest of more than 10,000 acres. The east side and west side are separated by Lake Cushman and North Fork of the Skokomish River. A wildfire on the east side of Lake Cushman could easily endanger the entire east side area and any of the over 1,000 homes or structures. The west side of lake Cushman is not within a designated fire protection district. Additionally, all structures on the west side have off-grid utilities, if any. The Lake Cushman east side and west side Wildland Urban Interface areas have independent fire dangers. A fire on the west side is not likely to spread across the lake to the east side and vise versa. However, a fire on the north end of the lake, in the Staircase area, may come unchecked down both sides of the lake. In all areas wildfire has the opportunity to be spread by ground or through the crowns of the trees, or both.

#### 2.1 Lake Cushman Firewise Council

The origin of the Lake Cushman Firewise Council resulted when several concerned residents of the Lake Cushman neighborhoods were inspired by Firewise presentations and, with the collaboration government agencies, neighborhoods have joined together to create this Community Wildfire Protection Plan. Community meetings involving a broad selection of representatives from the local fire department, Mason County Department of Natural Resources and Parks, Washington Department of Natural Resources, U.S. Forest Service, and property owners have been held with a focus on the feasibility of creating such a plan. (Appendix 1 provides information about collaborating organizations)

#### 2.2 Neighborhood Descriptions

In the 10,000 acres that are within the Lake Cushman Firewise Council boundaries, there are over 3000 different parcels and more than 1000 homes. The majority of these parcels are organized into twenty-four established neighborhoods. Each neighborhood has a slightly different flavor and history, but when it comes to wildfire risk the neighborhoods realize we are all in this together. What follows is a brief description of the neighborhoods.

#### 2.2.1 Lake Cushman divisions 1-19 (see maps in section 2.4 for layouts and location)

Division 1: This division is bisected by State Highway 119 (SR119). A community water front park is included.

Division 2: 142 lots located at the north end of Lake Cushman. It is bounded on 1 side by Lake Cushman.

Division 3: 194 lots located at the north end of Lake Cushman. It is bounded on 1 side by Lake Cushman.

Division 4: 151 lots located at the north end of Lake Cushman. It is bounded on 1 side by Lake Cushman.

Division 5: 136 lots located on the east side of SR119. Lake Cushman Maintenance Company (LCMC) office is located in this division along SR119.

Division 6: 160 lots located on the west side of SR119. It is west of LCMC office.

Division 7: 172 lots located on the west side of SR119 adjacent to division 6. 5 holes of the golf course are in this division.

Division 8: 203 lots located on the west side of SR119. It is bounded by Tacoma Power transmission lines and SR119. 4 holes of the golf course are in the center of this division.

Division 9: 124 lots located along a private road on the west side of SR119. It is in a lower area adjacent to Lake Kokanee. Single road access to this division. There is a community park in this division.

Division 10: 201 lots on the bluff at the south end of Lake Kokanee. A transmission line right-of-way transects this division.

Division 11: 41 lots adjacent to Lake Cushman. The division is in a narrow band between SR119 and Lake Cushman.

Division 12: 175 lots south of Lake Kokanee. It is bounded on one side by a transmission line right-of-way.

Division 13: 10 lots adjacent to Lake Cushman road.

Division 14: 62 lots at the south end of Lake Cushman. There is a community park in this division.

Division 15: 9 lots along Lake Cushman road.

Division 16: 150 lots located south of Lake Kokanee. A transmission line right-of-way transects this division.

Division 17: 130 lots located south and adjacent to division 7. It is along the east shore of Lake Kokanee.

Division 18 (blocks 1,2 & 3): Blocks 1 & 2 => 136 lots, block 3 => 65 lots.

Division 19: 59 lots surrounding Lake Standstill. Fire district 18 fire station is in this division.

#### 2.2.2 Lake Cushman East side

Lake Cushman East-side division consists of 6 blocks on Dow Mountain: Block  $1 \Rightarrow 14$  lots, block  $2 \Rightarrow 42$  lots, block  $3 \Rightarrow 27$  lots, block  $4 \Rightarrow 13$ , block  $5 \Rightarrow 9$ , block  $6 \Rightarrow 72$  lots. These are nominal 5 acre lots. No utilities service the area. These lots are in steep terrain (>30% slope).

#### 2.2.3 Lake Cushman West side

Lake Cushman west-side division consists of 3 blocks on the west bank of Lake Cushman. These lots are in steep terrain (>30% slope).

Block 1 = >42 lots, block 2 = >33 lots, block 3 = >23 lots.

#### 2.2.4 Lake Cushman Resort & Campground

Lake Cushman resort has 12 cabins, 13 RV sites & 46 tent sites with day use area. Lake Cushman Campground has 82 campsites and accommodation for group camping.

# 2.2.5 Sunrise Resort

Dow Creek Resort is near and provides access to the 10-mile long Lake Cushman. The campground offers every kind of outdoor activity, from hunting and fishing to golf and water skiing.

# 2.2.6 Proposed developments

Parkerville (north end of Lake Cushman) may be developed into Mt Washington estates. 650 acres between Hoodsport and Lake Cushman division 16 may be developed.

Table 1: Summary of Lake Cushman Firewise Council Neighborhoods

Neighborhood	Access	Hydrant availability	Water access
Division 1	Asphalt Roads		Public water
Division 2,3,4	Asphalt Roads		Public water
Division 5-8,11,14-19	Asphalt Roads	yes	Public water
Division 9,10,12,16	Asphalt Roads		Public water
Lake Cushman Resort	Asphalt Roads		Private well
Sunrise Resort	Gravel Roads		Private well
Lake Cushman East Side	Gravel Roads	None	Private well
Lake Cushman West Side	Gravel Roads	None	Private well

# 2.3 Surrounding Environment and Large Tree Farm Neighbors

# 2.4 Lake Cushman Firewise Council Defined Geographically

Using topographic maps and aerial photos, the group defined an area that would be most affected by wild fire. It was determined there are few natural features that would serve as fire break boundaries. The wildfire urban interface is defined as 2 miles from the outer edge of lake Cushman divisions. The 2 mile line is indicated on figures 2 & 3.

NOTE: GIS data is available from Mason County. A CD of the data and the viewing program (ARCreader) .

NOTE: Firewise Council can identify features and provide waypoint data sets to the county for inclusion in their GIS database.



figure 1: Topographic map of Lake Cushman Firewise Community (1984)




figure 2: Aerial photo of upper Lake Cushman area (1994). Red line indicates wildfire-urban interface.




Figure 3: Aerial view of lower Lake Cushman (1994). Red line indicates wildfire-urban interface.

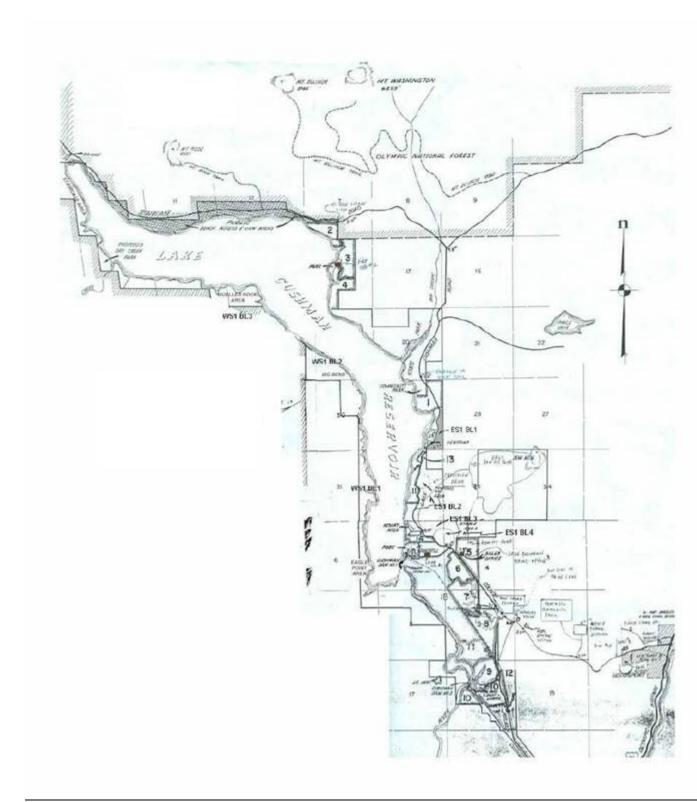


figure 4: Lake Cushman division locations. Map has no scale. Divisions are indicated by numbers 1-20. Eastside & Westside divisions are also indicated (ES1 & WS1).

# **Firewise Community Assessment**

A fire risk assessment was performed by Charley Burns, Fuels Reduction Specialist, Washington Department of Natural Resources on August 3, 2005. It showed that Lake Cushman is a "high risk" fire area. Table 2 shows the format that will be used to summarize the fire risk evaluation results.

Table 2. Firewise Neighborhood Assessment Results

Lake Cushman Communities	Score	Notes
Division 1	82	
Division 2	100	
Division 3	100	
Division 4	100	
Division 5	91	
Division 6	78	
Division 7	79	
Division 8	79	
Division 9	100	
Division 10	87	
Division 11	110	
Division 12	87	
Division 13	88	
Division 14	87	
Division 15	101	
Division 16	91	
Division 17	77	
Division 18.1 & 18.2	82	
Division 18.3	72	
Division 19	77	
Westside #2	117	
Eastside #1		Not evaluated

Other communities	Score	Notes
Lake Cushman Resort	107	
Camp Cushman	102	
Govey Road	123	
Sunrise Resort		Not evaluated

# **Score Risk Assessment**

<39 Low Risk

40 – 69 Moderate Risk

70 – 112 High Risk

>113 Extreme Risk

# 3.0 Collaboration

The Lake Cushman Firewise Council is collaborating with state, county, city and local fire districts. Table 3 provides general information about the collaborators. Appendix 1 provides additional information about this group.

Table 3: Lake Cushman Firewise Council list of Collaborators

Collaborator Type	
Fire District 18	Emergency Response
Mason County	County Government
Washington State Department of Natural Resources	State Government
US Forest Service	Federal Government
Lake Cushman Maintenance Company	Private organization
Lake Cushman Resort	Private company
Sunrise Resort	Private company

# 4.0 Community Wildfire Planning Committees

Building on the spirit and enthusiasm to be proactive regarding fire prevention in the community, areas of Firewise focus were identified and relevant committees were formed. The purposes of the committees are threefold:

- 1. To provide an opportunity for neighborhood members to share their expertise or interest relative to fire prevention;
- 2. To provide input to the Lake Cushman Firewise Council Community Wildfire Protection Plan;
- 3. To provide opportunities to spread the word about Firewise through neighborhood networking.

Three primary committees were formed with the task of drafting an achievable action plan relative to their committee area of focus. What follows are the action plans created by the following committees: Emergency Response/Evacuation Committee, Education and Public Relations Committee; Fuel Reduction Committee.

#### 5.1 Emergency Response/Evacuation Plan

The Emergency Response committee is working with the local fire department (Fire District 18) to determine what property owners should do during various emergencies. Once a plan is created, they will communicate this information to property owners.

- 1) Define neighborhood area boundaries:
  - a) Identify property owners in each neighborhood area
    - Lake Cushman Maintenance Company (LCMC) maintains an updated list of property owners.
  - b) Update GIS data set for property improvements
    - i) Structures, roads & trails.
    - ii) Fire hydrants
- 2) Define Emergency Response Plan:
  - a) Collect contact information for people in each neighborhood area.
  - b) Identify Area Leaders / Block Captains for each area who will be responsible for contacting people in their area.
  - c) Establish Emergency Response Plan or, minimally, a phone tree plan for each area
    - i) Communicate area plan to appropriate property owners.
    - ii) Develop back-up plan for communication if telephones are down.
    - iii) Prepare people for evacuation in steps per statewide guidelines.
    - iv) Define appropriate contacts for communication with professional emergency responders.
- 3) Define Evacuation Plan:
  - a) Identify access roads in each neighborhood area
    - i) Specify type of road, width.
    - ii) Identify potential hazards in specific disaster scenarios.
  - b) Identify potential alternates for emergency access/escape or firebreaks
    - i) Existing trails, old roads or clearings.
    - "Opportunity points" where minimal clearance with bulldozer or backhoe could create quick access.
  - c) Identify short-term "safe areas" to harbor people and animals in case evacuation is not possible.
    - i) Identify minimal support systems (water, sanitation, and so on) for "safe areas" for a two-day minimum.
  - d) Define Evacuation Plan for each neighborhood area
    - i) Contacts with emergency agencies to communicate information and to establish evacuation guidelines.
    - ii) Temporary rendezvous location outside of threatened area.
    - iii) System to assure everyone is "checked out".
    - iv) Logistics to evacuate people and animals.
    - v) Logistics to notify "all clear" and to facilitate re-entry into homes.
    - vi) Consider an evacuation drill, at least for one or two divisions: experiences to be conveyed to everyone to minimize problem areas in case of a real disaster.
    - vii) Communicate outline of evacuation plan to all residents so everyone knows what to expect.

# **Emergency Access**

Encourage property owners to attach a Knox box to any locked gate (a Knox box is a special box that is only accessible to firefighters and emergency personnel. Gate keys and combinations may be securely left in the box to allow access through gates for emergency personnel). See Appendix 2 for more information about obtaining a Knox box

#### 5.2 Education and Public Relations Plan

Educate property owners about the various things they can do to reduce the risk of wildfires.

To reach the greatest possible number of people, a variety of educational methods will be used. This will include presentations by recognized authorities, written material targeted to the property owners, and resource information that will be readily available.

#### <u>Presentations</u>

The education committee is attempting to determine the appropriate number of meetings/presentations for the property owners without overloading the property owners or duplicating existing efforts. A lot of information is currently available from various county, state and Firewise sources. However, there is a need for site-specific information.

The Education committee is suggesting three presentations. These may consist of the following:

- Winter Fuel reduction, thinning and pruning, and the related permit process
- Spring Firewise/Defensible space
- Fall burning permits or related topic

#### Mailers

To provide homeowners with written material that could also serve as reference, the Education committee suggests the creation of a "Welcome basket" consisting of information gleaned from county, state and federal sources (Firewise and other organizations). This package would be sent to all current homeowners and to new property owners as property ownership changes.

In addition, the education committee suggests that there are two annual mailings. For 2006 those mailings would consist of the following.

- Spring Emergency Response, Fire Hazard
- Fall burn permit information; may be annual mailer

## Web site

To provide a reference resource, the Education committee suggests the creation of a web site. The web content would echo much of the content that was in the presentations and the mailings, as well as links to other important information.

A web site is to be established. Web space and an owner still need to be defined. An example firewise web sites are www.toltfirewise.org www.skagitcd.org/firewise.htm

#### **Public Relations**

To try and reach as many people as possible, this committee would like to recommend some additional educational/public relations activities. These may consist of the following.

- Articles in neighborhood association newsletter and local newspapers
- Information booth at local events.

# Additional activities/ideas:

Identify funding for marketing materials.

Create reminder give-aways, items to distribute to property owners with tips, hints and other Firewise-related information.

Create Firewise "arboretum", a sample of defensible landscaping plants at a local county park or entrance to one or more of the established neighborhoods.

#### 5.3 Fuel Reduction Priorities and Recommendations Plan

One of the more troubling issues in the area is the abundant amount of fuel for a potential wildfire. The existing forest stands tend to be very dense and there is a lot of brush. The Fuel Reduction committee is to come up with suggestions to reduce the fuel.

#### 1. Reduce fuels and improve visibility along main access roads

- Apply for grants similar to WUI (apply for in 2006).
- Organize community clearing projects.
- Encourage property owners to clear, thin and chip along roads and drives

# 2. Expand fuel reduction program along secondary roads, drives, and other access points

In addition to improving access and visibility on the main roads, we want to identify additional sources of funding to expand on brush clearing along all of the roads in the area that need this treatment since the nature of the contiguous forested area dictates that all roads in the area be included in a fuel reduction program.

#### 3. Increase number of homes and structures with appropriate defensible space

One of the best ways to minimize damage to homes is to reduce the fuel around the house and create a defensible space.

- Refer to education committee for Firewise and other information
- Identify sample homes around Lake Cushman

# 4. Expand defensible space concept by "feathering" tree and plant density

- Educate homeowners how to expand defensible space.
- Examples of good landscaping practices
- Washington DNR/State Farm Insurance video

#### 5. Maintain existing natural and man-made fuel breaks (such as the power line right-of-way)

With a large expanse of interconnected properties, existing fuel breaks may be critical in controlling any future wildfires. These breaks, such as the power line right-of-way, also allow access to the interior of the properties. We want to encourage property owners to maintain these existing fuel breaks. To accomplish this we plan on the following.

- Contact PUD 1 & PUD 3 (power line right-of-way) and obtain their maintenance plans.
- Work with Fire District 18 or similar group to apply for grant to purchase chipper. Make chipper available to property owners on certain days.

# 6. Encourage good forest management practices to thin and prune trees

- Work in conjunction with the education committee
- Provide harvest/thinning permit information to property owners
- Locate list of consultants to assist property owners (see Appendix 5)
- Encourage property owners along main road to thin appropriately to serve as examples for all property owners
- Work with abutting property owners to create and maintain fuel breaks.

# 7. Thin and remove brush/fuel in greenbelts.

- Work in conjunction with the Lake Cushman Maintenance Company (LCMC).
- Encourage property owners to work with LCMC to cleanup greenbelts.

#### 6.0 Conclusion

The area defined by the Lake Cushman Firewise Council is composed of a group of enthusiastic and concerned neighbors representing diverse neighborhoods who collectively form a community. There exist real opportunities to do great work relative to wildfire education and prevention in this community. Organizing, coordinating and drafting the Lake Cushman Firewise Council Community Wildfire Protection Plan is a unified effort. The Lake Cushman Firewise Council participants are responsible for drafting this plan and look towards our government collaborators for support in our efforts to educate our neighbors, reduce hazardous fuels and conditions near or en route to our homes (or our neighbors' homes) and be responsible stewards of our dynamic ecosystem.

# Appendix 1 Participating Organizations

The following is some brief information about the various groups and organizations supporting the efforts of the Lake Cushman Firewise Council:

#### **Neighborhoods and Related Associations**

Lake Cushman division 9 community watch K-9'ers – DNR boat launch volunteers

#### Non-government/private Organizations

Lake Cushman Maintenance Company Lake Cushman Resort Sunrise Resort Lake Cushman Booster Club

#### **Government Organizations**

Washington State Department of Natural Resources

The people of Washington own more than 5 million acres of land - forests, farms, commercial properties and underwater lands - all of which are managed to provide benefits to the people. The Department of Natural Resources' mission is: To provide professional, forward-looking stewardship of our state lands, natural resources and environment; and to provide leadership in creating a sustainable future for the Trusts and all citizens.

The DNR also protects other public resources- fish, wildlife, water, etc. Two of the largest and most important responsibilities in resource protection are fire prevention and suppression and regulating forest practices (or timber harvest). www.dnr.wa.gov/

The DNR manages approximately 4,000 acres of State Trust timberlands that border the Lake Cushman Firewise Council area of concern.

#### U.S. Forest Service

The Olympic National Forest lands (including the Wonder Mountain and Mount Skokomish Wilderness areas) borders the Lake Cushman Firewise Council area of concern. The Forest Service is responsible for fire suppression on Forest Service managed lands, and the Forest Service takes an active interagency role in prevention and education relative to forest fires. <a href="www.fs.fed.us/r6/olympic">www.fs.fed.us/r6/olympic</a>

#### U.S. Park Service

The Olympic National Park with its glacier capped mountains and magnificent stands of old-growth trees borders the northern end of Lake Cushman. In conjunction with the DNR, U.S.F.S, and the Mason County Fire Protection District # 18, the Olympic National Park takes an active role in fire prevention and fire suppression, to protect park resources and the safety of their visitors, employees and neighbors. <a href="www.nps.gov/olym">www.nps.gov/olym</a>

# Appendix 2

#### **Knox Boxes**

If there is a fire or other emergency, it is critical that the Fire Department have rapid access to your property. If you have a locked gate to your property, this can delay the Fire Department's response. One way you can make it easy for emergency personnel to access your property (without damaging anything) is to install a Knox box on the gate.

Knox boxes are a secure system that allows Fire and Emergency personnel access to your locked gates. These boxes can only be opened by Fire and Emergency Medical personnel (Police do not have access). In fact, some of the boxes are set up in such a manner that once installed you do not even have access to the box.

The box itself can contain keys to locks, access codes, or even override switches to gates or other locked areas on your property.

The Knox box lock box system utilizes a single master key, with all lock boxes within Fire District 18 jurisdiction keyed to the same master key. The master key is secured with only authorized Fire Department personnel having access to the master key.

Having a Knox box on your locked gate will speed Fire District 18's response time and may help save your property in case of an emergency.

For more details or to purchase and install a Knox box, contact:

# Appendix 3

# Skokomish watershed

The North fork of the Skokomish River is a river that starts by draining the southeast corner of the Olympic Mountains in Mason County, Washington. It flows southeasterly entering Hood Canal (a fjord of Puget Sound) at Hoodsport, Washington. Lake Cushman and Lake Kokanee are maintained by Cushman Dam No. 1 and Cushman Dam No. 2 respectively on the North fork of the Skokomish River.

# Appendix 4

# Harvesting Tress and/or Land Clearing

If landowners are contemplating harvesting timber, cutting trees or clearing land, it is likely a permit would be required. Contact Mason County and/or the Washington State Department of Natural Resources regarding specific requirements.

The consequences of conducting an activity without the required permits range from a significant fine to a \$10,000.00 civil penalty to the automatic imposition of a six year development moratorium. The moratorium can be in addition to fines and civil penalties. The affect of the moratorium is to preclude Mason County from accepting or approving any application related to conversion of forest land to non-forestry uses such as to a residence, a commercial development or a pasture.

#### Appendix 5

# Fuel Reduction, Pre-commercial Thinning and Hand Slashing Contractors

Zane's Tree Service 360-432-9309 Custom cuts tree topping & logging 360-432-1760 Mt Washington Excavation 360-877-9460 B-line construction 360-426-4221

# Appendix 6 Firewise Community Assessment Form

# Wildfire Hazard Severity Form Checklist NFPA 299

This form may be used for individual houses or larger areas like developments or other types of applications

Name of area or address receiving assessment			
Census Data			
Track number			
Block group number			
Block number (s)			
A. Subdivision Design	Points	House	Notes
1. Ingress and egress	_		
Two or more roads in/out	0		
One road in/out	7		
2. Road width			
Greater than 24 feet	0		
Between 20 and 24 feet	2		
Less than 20 feet wide	4		
3. All-season road condition			
Surfaced, grade < 5%	0		
Surfaced, grade > 5%	2		
Non-surfaced, grade < 5%	2		
Non-surfaced, grade > 5%	5		
Other than all-season	7		
4. Fire service access			
< = 300ft, with turnaround	0		
> = 300ft, with turnaround	2		
< = 300ft, no turnaround	4		
> = 300ft, no turnaround	5		
5. Street signs	_		
Present (4 in. in size and reflectorized)	0		
Not present	5		
B. Vegetation ( Fuel Models)			
1. Predominant vegetation			
Light ( grasses, forbs )	5		
Medium (light brush and small trees)	10		
Heavy ( dense brush, timber, and hardwoods)	20		
Slash ( timber harvest residue)	25		
2. Defensible space			
More than 100 ft of treatment from buildings	1		
More than 71 -100 ft of treatment from buildings	3		
30-70 ft of treatment from buildings	10		
Less than 30 feet	25		
C. Topography			
1. Slope			
Less than 9%	1		
Between 10-20%	4		
Between 21-30%	7		
Between 31-40%	8		
Greater than 41%	10		

	D. Additional Rating Factors
0 - 5	Topography that adversely affects wildland fire behavior
0 - 5	2. Area with history of higher fire occurrence
0 - 5	3. Areas of unusually severe fire weather and winds
0 - 5	4. Separation of adjacent structures
	E. Roofing Materials
	1. Construction material
0	Class A roof ( metal, tile)
3	Class B roof ( composite)
15	Class C roof ( wood shingle)
25	Non-rated
	F. Existing Building Construction
0	1. Materials ( predominant)
0 5	Noncombustible siding/ deck Noncombustible siding/ wood deck
5 10	Combustible siding and deck
10	2. Setback from slopes > 30%
1	More than 30 feet to slope
5	Less than 30 feet to slope
0	Not applicable
	G. Available Fire Protection
	1. Water source availability ( on site)
0	500 gpm pressurized hydrants < 1000ft apart
1	250 gpm pressurized hydrants < 1000ft apart
3	More than 250 gpm non-pressurized, 2 hours
5	Less than 250 gpm non-pressurized, 2 hours
10	No hydrants available
	2. Organized response resources
1	Station within 5 miles of structure
3	Station greater than 5 miles
	3. Fixed fire protection
0	Sprinkler system (NFPA 13, 13R, 13D)
5	None
	H. Utilities ( Gas and Electric
	1. Placement
0	All underground utilities
3	One underground, one aboveground
5	All aboveground
	I. Totals for Risk Assessments
	Totals
	1. Low Hazard: < 39 points
	2. Moderate Hazard: 40-69 points
	3. High Hazard: 70-112 points

4. Extreme Hazard:

113 > points