# Snoqualmie Corridor Recreation Plan

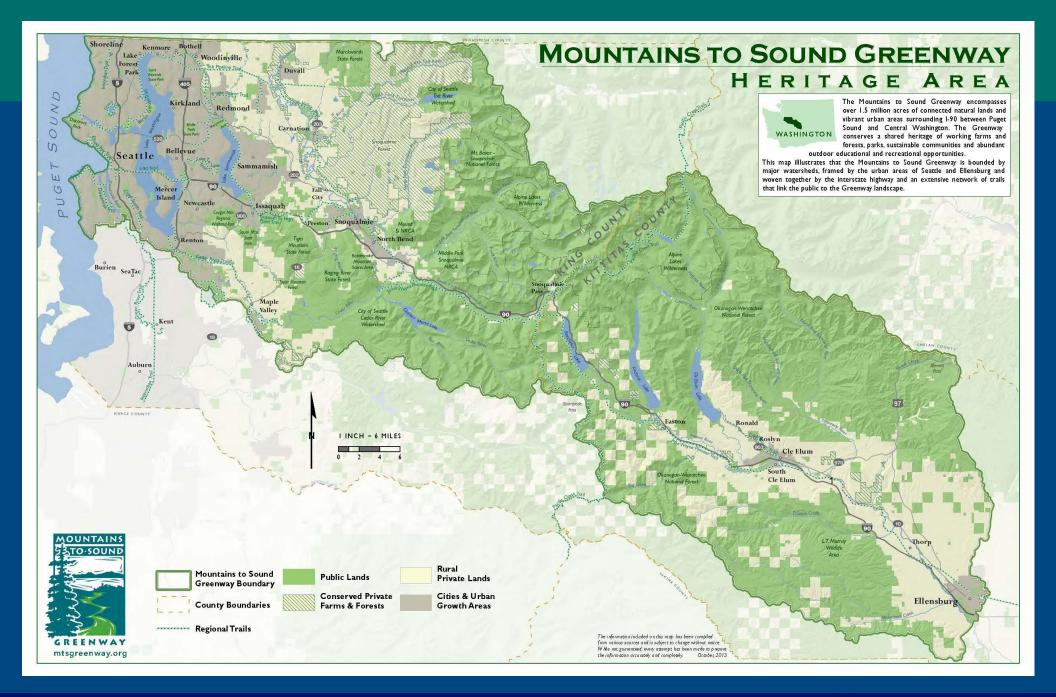
for State Trust Lands and Natural Areas

managed by The Washington State Department of Natural Resources



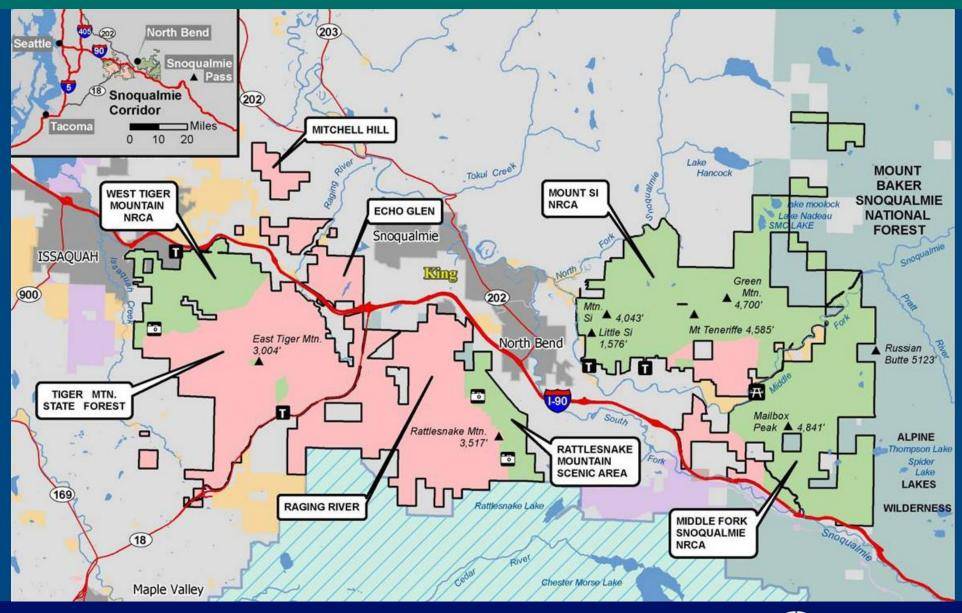
WASHINGTON STATE DEPARTMENT OF Natural Resources

www.dnr.wa.gov





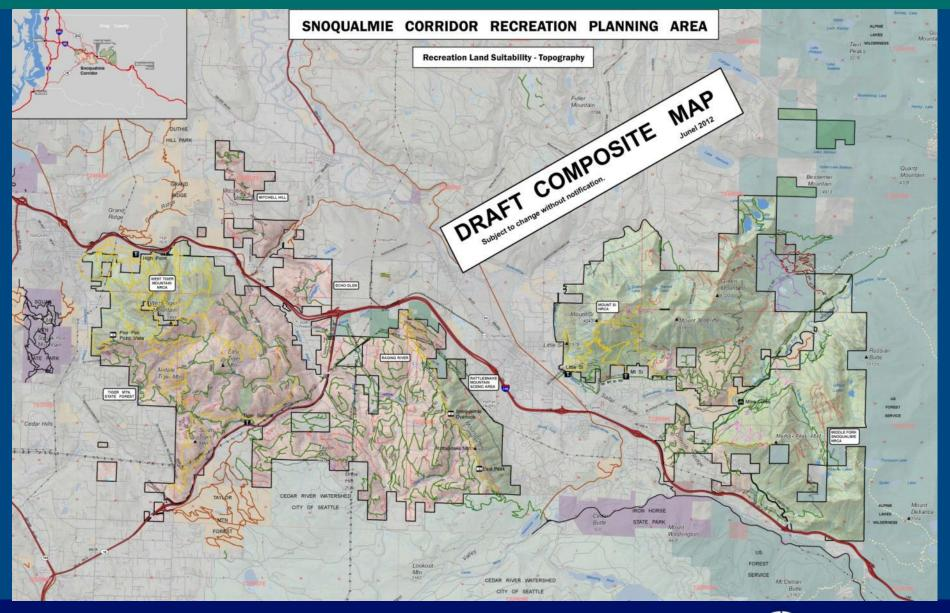
## **Planning Area**





WASHINGTON STATE DEPARTMENT OF Natural Resources

## Landscape Connections





WASHINGTON STATE DEPARTMENT OF Natural Resources

# **Purpose of planning**

- Develop objectives for managing recreation for next 10-15 years.
- Identify opportunities for connections across the landscape.
- Identify partnerships and volunteer opportunities.
- Determine what types of recreation will be provided in the forests and where.
- Establish priorities for implementing the plan.





# **Planning Goals**

- Public safety
- Compatible with state trust and Natural Areas management obligations
- Resource protection
- Quality user experience





WASHINGTON STATE DEPARTMENT OF NATURAL RESOURCES

## **Planning Process & Timeline**

<b>FALL</b> 2011	<b>PHASE 1: PREPLANNING</b> Determine the need and scope, project team, stakeholder involvement plan, and data collection needs
<b>WINTER</b> 2012	PROJECT KICKOFF Public Meeting, Finalize Recreation Planning Committee Committee to begin meeting in early March
WINTER & SPRING 2012	<b>PHASE 2: INVENTORY / LAND SUITABILITY</b> Determine the land suitability: gather biological, soil, geological and management data Determine community benefit and planning context for the project
SPRING & SUMMER 2012	<b>PHASE 3: RECREATION INVENTORY / PUBLIC INVOLVEMENT</b> Determine public issues and concerns, hold public meetings, collect recreation field data, online survey
SUMMER & FALL 2012	PHASE 4: ASSESSMENT Suitability analysis: opportunities and constraints Determine the 'BIG IDEA', or management concept for the planning area (what are we going to do where?)
WINTER & SPRING 2013	<b>PHASE 5: ALTERNATIVE(S)</b> Determine and describe the preferred alternative for the project, document preparation and production
<b>SUMMER</b> 2013	PHASE 6: SEPA PUBLIC REVIEW & COMMUNICATIONS SEPA is conducted, plan is edited and formatted for publication
<b>FALL</b> 2013	PHASE 7: ADOPTION Plan is adopted by the agency



## **Public Meeting: Listening Stations**

#### Station 1. Landscape **Connections**

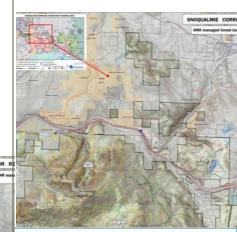
• What opportunities are there to connect trails between DNR-managed lands, communities, and local, state and federal lands?





#### **Station 3: Raging River State Forest**

- What recreational opportunities would you like to see?
- Do you have concerns about the future management of this area?



#### Station 4: Trust lands: surrounding the community of Preston

- What recreational opportunities would you like to see?
- What is your favorite place to visit?
- What is missing from your experience in this area?



nagement of this area? Natural Resources

#### **Station 2: Middle Fork Snoqualmie and Mt. Si NRCA**

- · What do you enjoy about recreation in this area?
- · What is your favorite place to visit?
- · What is missing from your experience in this area?
- · Do you have concerns about the future recreation management of this area?









#### Station 5. Questions and Issues we might have missed?

## **Recreation Planning Committee**

## **Data Gathering**

#### Assessment

- Biological Data
- Soils/ Geology Data
- Management Data
- Field Visits
- Field Inventory of Current Use
- Public Input
- Recreation Trends
- User Survey
- Adjacent Land Uses
   & opportunities
- Community Input

- Land Suitability AnalysisField Visits
- Issue Sorting from:
  - Survey Results
  - Public Meeting
  - Committee Input
  - Ongoing Public Input
- Evaluate Costs of Capital
- Development & Maintenance

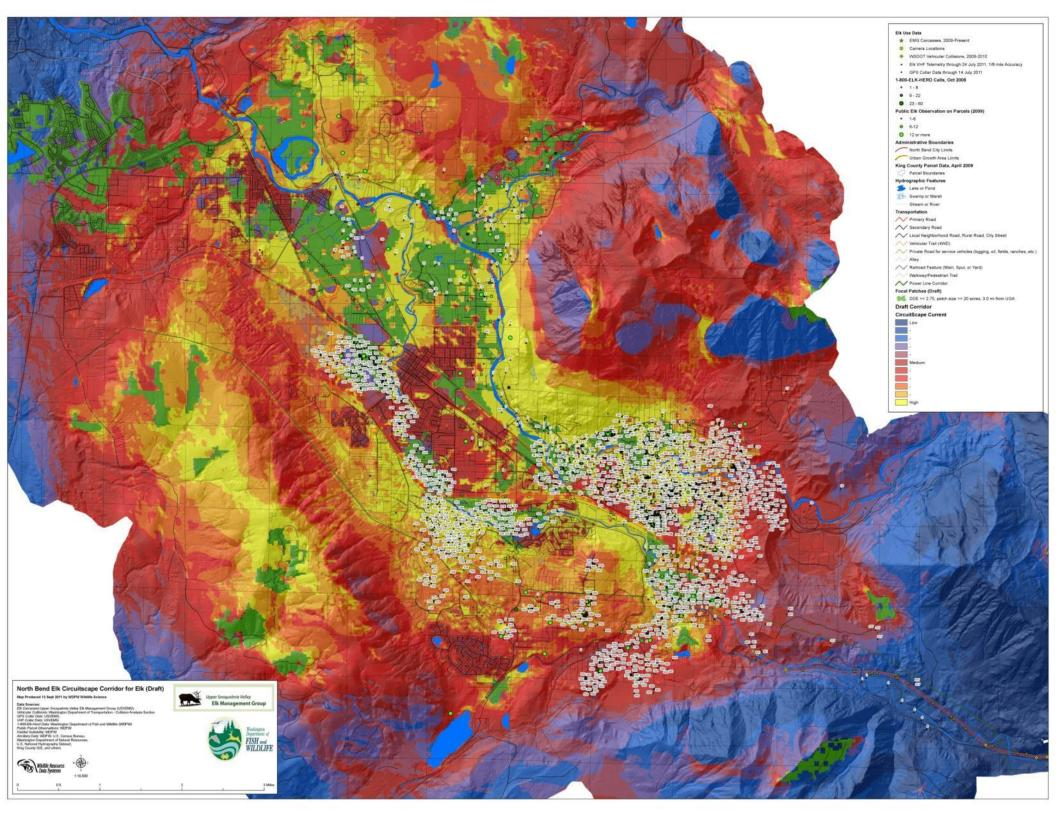
## Recommendations

- Committee Brainstorming
- Preliminary
   Recommendations
- Develop/Review Draft Recreation Concept Plans
- Prioritize Implementation Timeline
  - Final Concept Plan
  - Committee Recommendation





ALL MAN



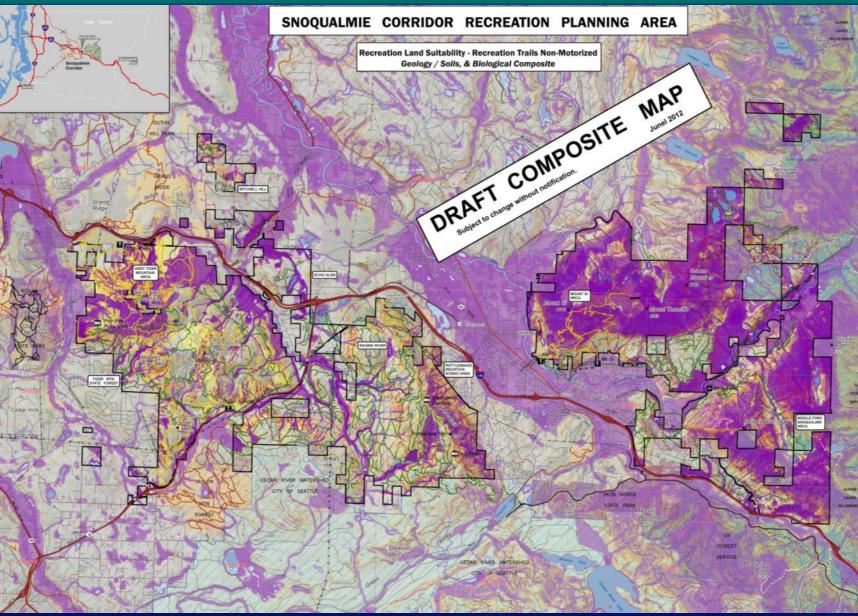
## Land Suitability Assessment

Biological Criteria	Geologic / Soils Criteria	Management Criteria
Wetlands and wetland buffers	Soil types	Communication sites
Fish habitat	Erosion potential	Rock sources
Riparian areas and riparian buffers	Poor drainage	Private mining and rock removal
Talus, cliffs, caves, and balds	Deep-seated landslides	Utility easements & BPA substation
Suitable Marbled Murrelet habitat	High potential for landslides	Proximity to correctional facilities
Northern Spotted Owl nest patches	Slope steepness	Proximity to private residences and rural roads
Elk, Columbian Black Tailed Deer	Perched water tables	Water sources and watersheds
Mountain goat habitat	Alluvial fans	Cultural/archaeological resources
High quality and rare plant communities	100 year flood plains	Conservation easements
Sensitive, threatened, or endangered species		Private in-holdings

# **Recreation Land Suitability** Maps guide recreation planning efforts **Biology** Soils Geology Management



## **Composite Suitability Map**



Criteria: •Biology •Soils /Geology •Management





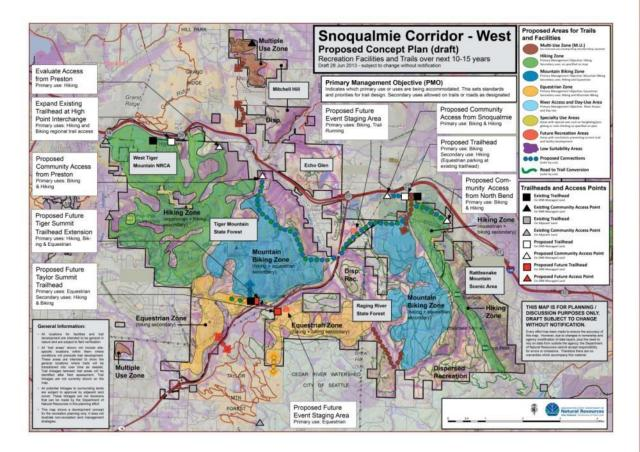
www.dnr.wa.gov

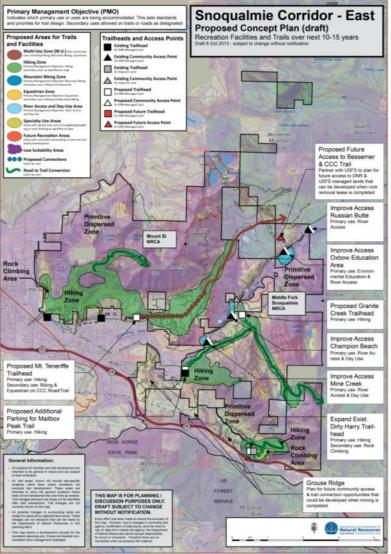
# **Field Trips**





## **Draft Recreation Plan**



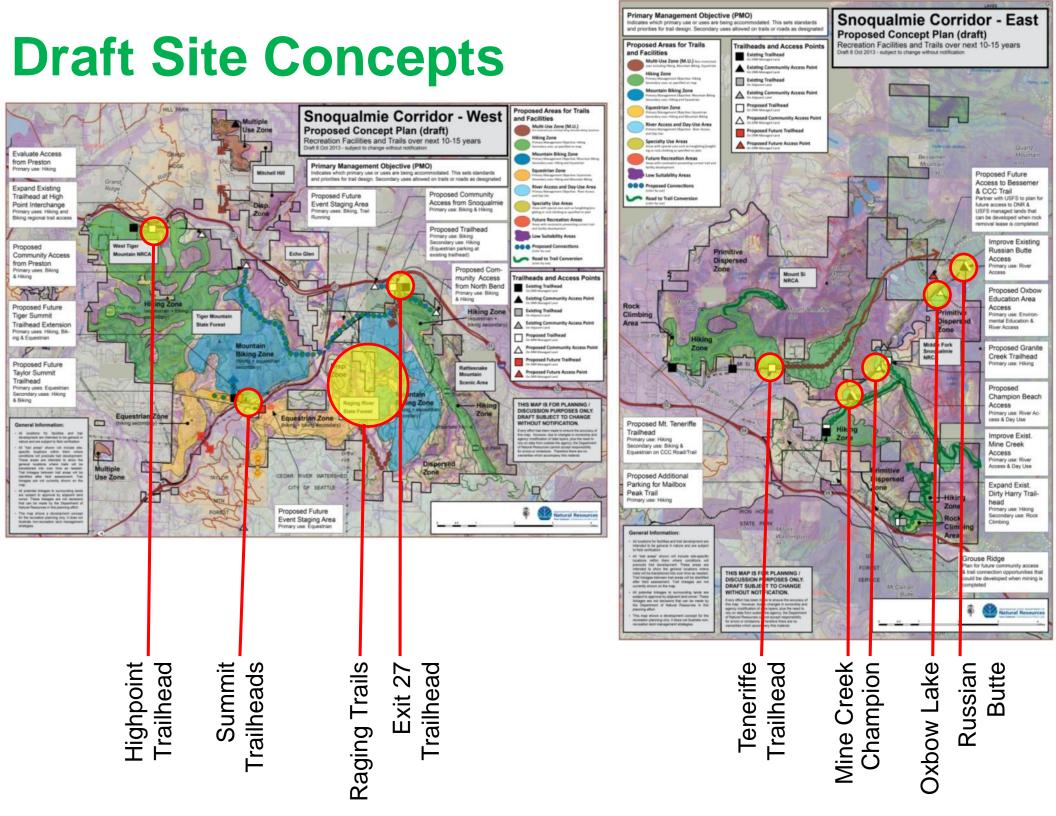


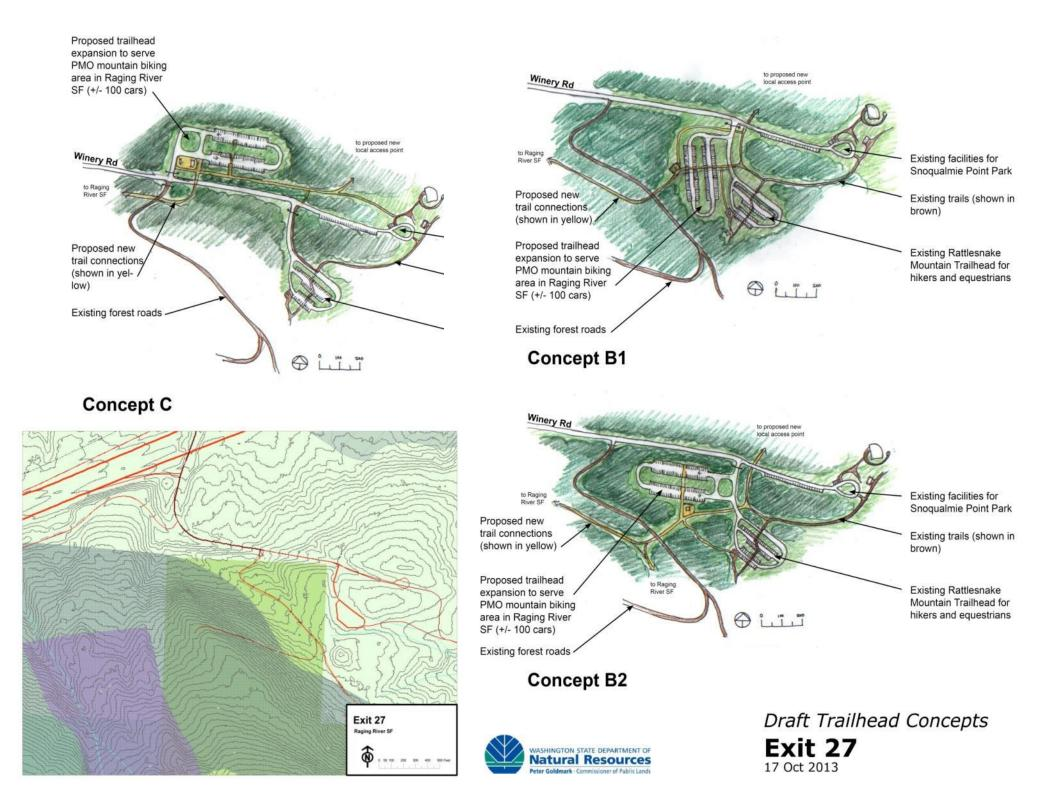


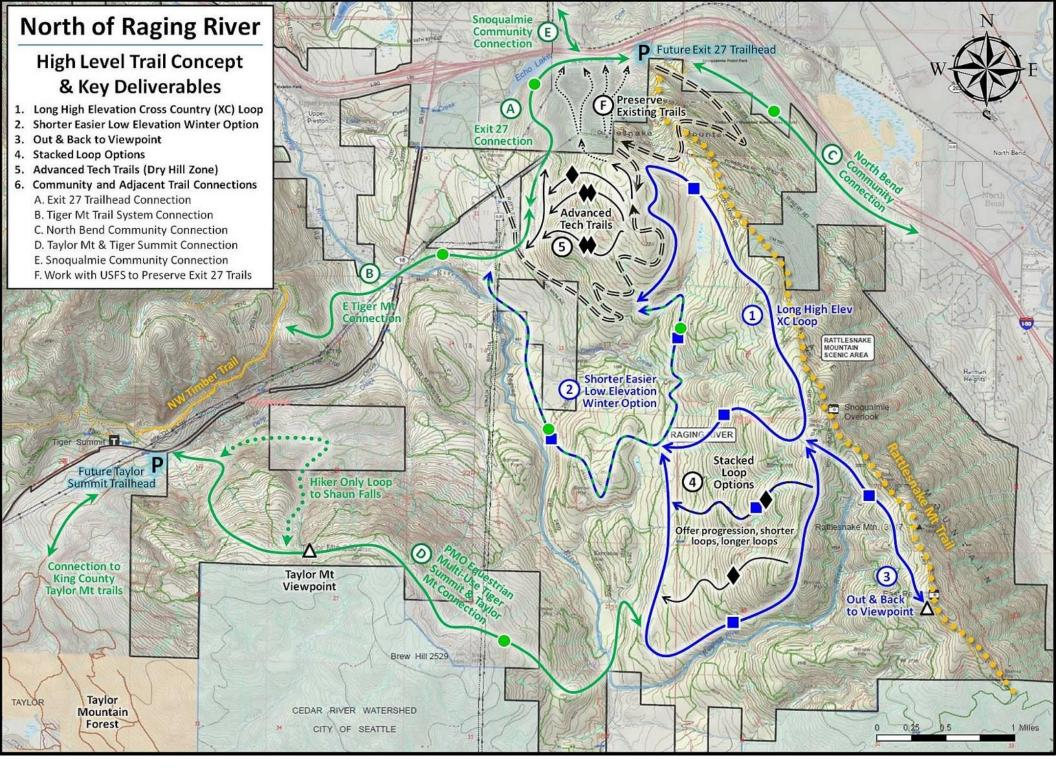
## **Implementation Priorities and Phases**

hase	Landscape	Project
Phase I	Tiger Mountain State Forest	PMO Biking Area: improve and expand mountain biking trail system or East Tiger
	& West Tiger Mountain	Connections: improve connections from Tiger Summit Trailhead to hiking, biking and horseback riding opportunities
	NRCA	Local Access from Preston to East Tiger: work with surrounding
		landowners to establish local access for hikers and bikers
	Raging River State Forest & Rattlesnake	Local Access from North Bend: pursue partnerships and work with surrounding landowners to establish local access to Rattlesnake Mountain Trailhead and to future Raging River State Forest trail system.
	Mountain Scenic Area	PMO Biking Area: develop new mountain biking trails, providing a variety of experiences; hiking and horseback riding to be secondary uses when compatible; uses to be separated where practical
		Trailhead at Exit 27: pursue partnerships to develop a new trailhead serving the PMO mountain biking area in the Raging River
		PMO Equestrian Area: develop equestrian connections from Raging River State Forest to Taylor Mountain County Forest;
	Mount Si NRCA & Middle Fork Snoqualmie NRCA	Middle Fork River access and day-use: evaluate, design and develop river access and day use opportunities; pursue partnerships to develop a consistent management strategy in the valley
		Mount Teneriffe Trailhead: develop new trailhead for hiking to Teneriffe Falls and summit and for hiking, biking and horseback riding or the CCC Road
		Mount Teneriffe road to trail: develop new hiking trail up to summit area using existing road-to-trail conversion where practical
		Granite Creek Trailhead: develop new trailhead near Granite Creek
		Flats and construct new hiking trail connection to the Granite Creek Trail Granite Creek Trail: improve existing Granite Creek Trail for hiking to Granite Lakes
		Dirty Harry road to trail: develop sustainable trail from trailhead at Exit 38 to Dirty Harry's Balcony using existing road-to-trail conversion where practical
	Rural Lands	Local Access and Connections: work with King County to develop large loop, low density connections between Mitchell Hill, Grand Ridge and the trail along I-90 for hiking, biking and horseback riding
	Planning for future opportunities	Highway 18: monitor SR-18 improvement project and work with the Washington Department of Transportation to plan for future trailhead and recreation/wildlife crossings.
Phase II	Tiger Mountain State Forest	Preston Connection to East Tiger: develop trail connection for hiking and biking from Preston to East Tiger
	& West Tiger Mountain NRCA	Trailhead at High Point Interchange: develop new trailhead serving hiking trails in West Tiger Mountain NRCA as well as non-motorized multi-use trails on the north side of I-90 including the Issaquah-Preston Trail and Grand Ridge
	Raging River State Forest	PMO Equestrian Area: Plan and develop new equestrian trails in the Raging River accessed from Taylor Mountain County Forest; secondary uses to be hiking and biking if compatible.
	Mount Si NRCA & Middle Fork	CCC Trail: Complete existing CCC road-to-trail conversion for hiking, biking and horseback riding
	Snoqualmie NRCA	Dirty Harry Rock Climbing Area: develop and improve sustainable connections from Dirty Harry Trailhead to rock climbing opportunities and to Dirty Harry's Balcony
		Mailbox Peak Parking: expand parking near Mailbox Peak Trailhead if practical
	Rural Lands	Mitchell Hill: work with surrounding land owners and King County to plan and develop a trail network for hiking, biking and horseback riding

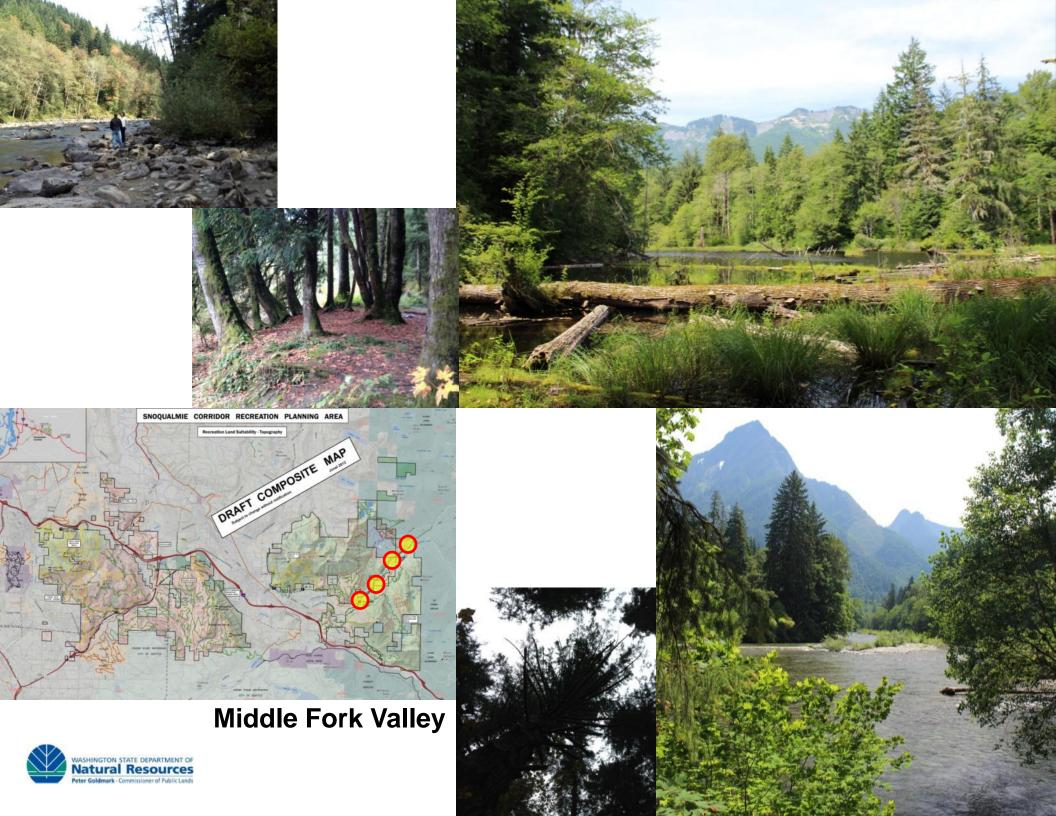
Phase III	West Tiger Mountain NRCA	Local Access from Preston to West Tiger: pursue partnerships to evaluate local access for hiking in West Tiger Mountain NRCA
	SR18 highway crossing	SR18 Crossing at Raging River: develop trail connection for hiking an biking between East Tiger and the Raging River State Forest, crossing underneath SR18 at the Raging River
	Raging River State Forest	Local accesses from Snoqualmie: pursue partnerships and work with surrounding landowners to develop local access to Raging River State Forest, Snoqualmie Point and Rattlesnake Mountain Scenic Area
	Mount Si NRCA & Middle Fork Snoqualmie NRCA	CCC Trail Connection: develop a new trail connection for hiking, biking and horseback riding from Mt. Teneriffe Trailhead to the CCC Trail
		Thompson Lake Connection: improve the existing hiking trail from Granite Lakes to Thompson Lake in the Alpine Wilderness Dirty Harry Trailhead: pursue partnerships to expand the existing
		trailhead for hiking and rock climbing South Fork River: evaluate day use opportunities along the South Fork
	Rural Lands	of the Snoqualmie River accessed from the Dirty Harry Trailhead Isolated Parcels SW of Tiger Mountain: work with King County and surrounding landowners to evaluate recreation opportunities
Future*	Tiger Mountain State Forest & Raging River State Forest (When SR18 improvements occur)	<ul> <li>Event Staging: pursue partnerships to plan and develop staging areas in the Raging River State Forest for organized events once new trail system are in place and traffic safety issues on SR18 are addressed. An area located in the north end of the forest would primarily serve trail running and mountain biking events. An area in the south end of the forest on Taylor Mountain would primarily serve equestrian events.</li> <li>Taylor Summit Trailhead: develop a new trailhead serving the PMO equestrian area in the Raging River State Forest accessed from the anticipated future summit-SR18 interchange. Work with WSDOT to coordinate the planning of new trailhead with interchange design.</li> <li>Tiger Summit Trailhead: develop a new trailhead serving hiking, bikin and equestrian opportunities on Tiger Mountain accessed from the anticipated future summit-SR18 interchange. Work with WSDOT to coordinate the planning of new trailhead with interchange design.</li> <li>PMO Equestrian area: Complete the development of trail network accessed from Taylor Summit Trailhead with equestrian as the primary use and hiking and biking as secondary uses where compatible, including potential access to vistas and unique features such as a possible hiking trail to Shaun Falls.</li> <li>SR 18 Crossing at Holder Creek: work with WSDOT to evaluate the practicality and suitability of developing a combined wildlife, hiking, an equestrian connection under SR-18 at Holder Creek between South Tiger and the Taylor Mountain County Forest in conjunction with SR-18 upgrades.</li> </ul>
	Mount Si NRCA & Middle Fork Snoqualmie NRCA	Connections: evaluate the practicality of developing loop trails connecting Mailbox Peak, Dirty Harry and Granite Lakes Bessemer: partner with the USFS to evaluate the possible future road-to trail conversion up to the CCC Trail and Bessemer Ridge. The road accesses both USFS and DNR-managed lands and is currently being used to support a rock removal lease.
		Grouse Ridge: Evaluate potential recreation opportunities in the Grouse ridge Area that could be developed after mining is completed. Identify priority access points and connection routes for future development
		nt on the completion of SR-18 improvements or leases at Bessemer and

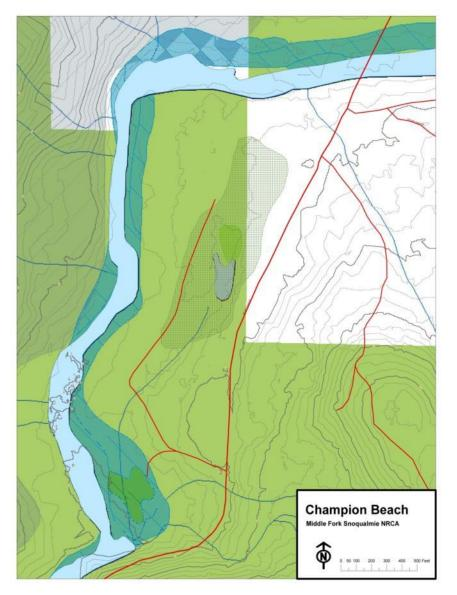


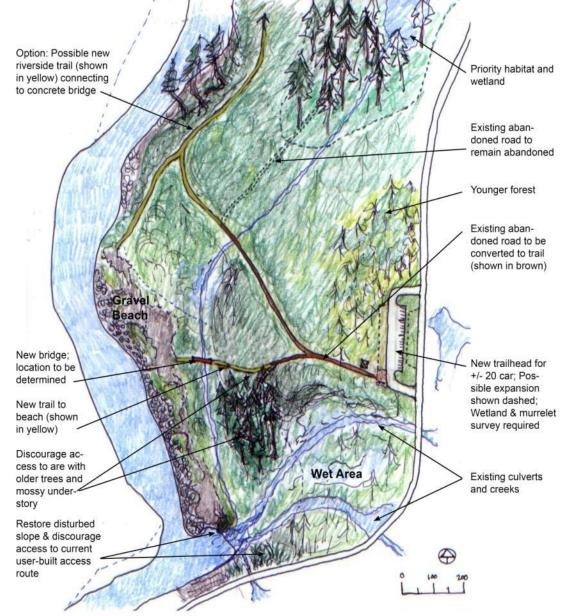




## **Evergreen Mountain Bike Alliance**







Draft Site Concept Champion Beach



conservation

research

### culture

recreation

education

restoration



volunteering

WASHINGTON STATE DEPARTMENT OF Natural Resources

timber

www.dnr.wa.gov