## Recreation and Trails Map

Note to Map Users: Extreme care was used during the compilation of this map to

**Discover Pass required** for vehicles

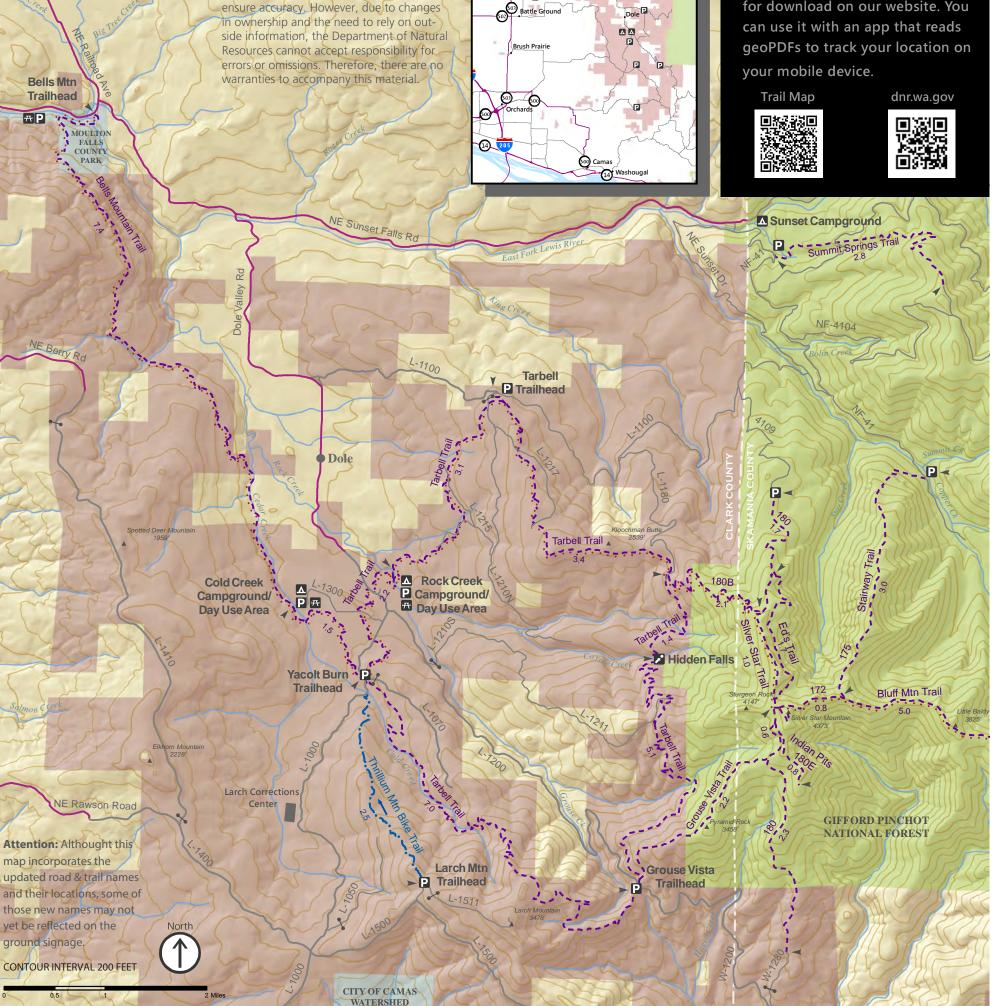


discoverpass.wa.gov

## Yacolt Burn **State Forest**

Non-Motorized Trails

 $oldsymbol{\mathsf{A}}$  geoPDF of this map is available for download on our website. You can use it with an app that reads geoPDFs to track your location on



Please stay on designated trails. If a trail is not posted with DNR signs, and does not appear on DNR maps, it is not approved for public use.



Trailhead Parking



Campground Day Use Area





Point of Interest



**DNR Trust Lands** 



**US Forest Service** 



County or Municpal Lands



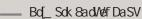
**County Boundary** 

----: [] W! ? f 4[] W! : adeW



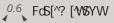












To report illegal activities, call toll free 1-855-883-8368, forestwatch@dnr.wa.gov



For current trail conditions, scan here



Know the rules scan here to learn more

WARNING: Gates shown on the map are normally closed. Other gates, not shown on the map, are normally open. However, they may be closed at any time to facilitate specific work projects.



www.dnr.wa.gov/recreation