Teanaway Community Forest Summer Recreation

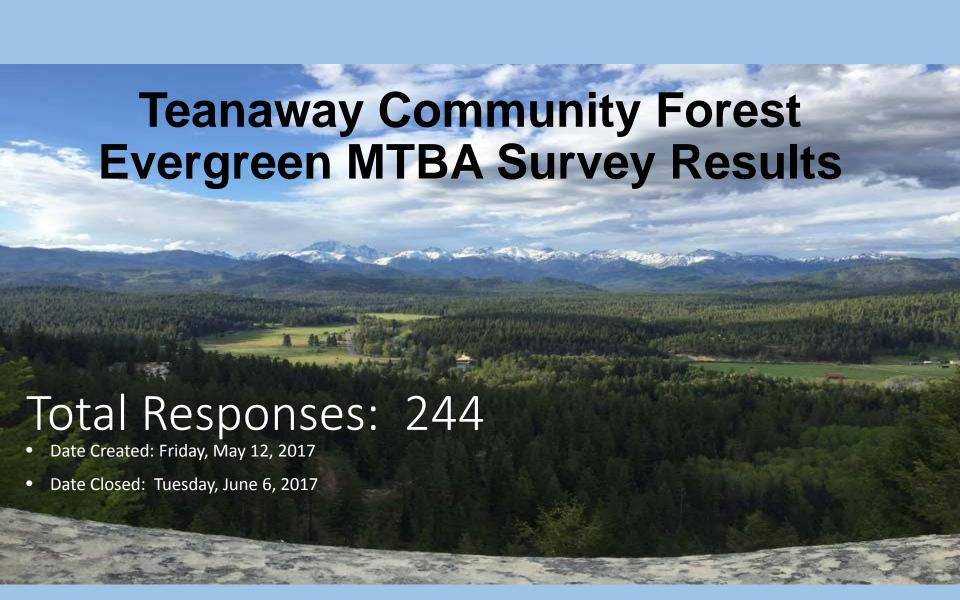






Summer Recreation Concept Mapping

- 10-15 year vision
- Community Forest
- Dual use with winter recreation
- Balance goals of Teanaway Community Forest
- Map, list and describe concepts
- Be Creative





Hunting



Birding











Recreation Planning Concerns

• 59% FOREST FIRE

• 31% ORV,

• 27% Disbursed Camping


• 13% TRESSPASS


• 9% Large Groups

4% Open Range, Wolves, Crime,
 H2O Rights




















History of Hiking in Teanaway



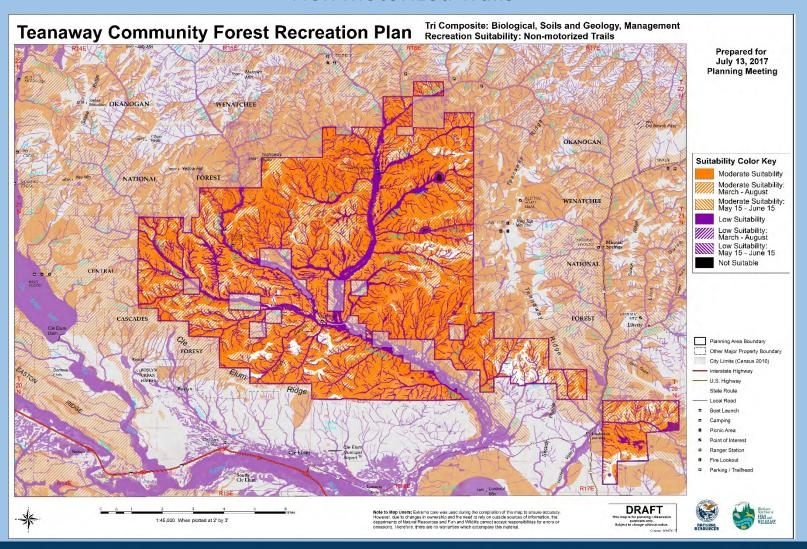
- Long history of people hiking in the Teanaway Basin
- Teanaway Country was published in 1980 by Signpost Books
- Trails highlighted in the book include:
 - Yellow Hill
 - Middle Fork Teanaway
 - West Fork Teanaway
- "Those living in western Washington have easy access to the Cascades, but often mountains on the western slopes are damp and wet and people then yearn for sun and dryness. I found myself frequently traveling over Snoqualmie Pass to the mountains east of the Cascade crest."
- "While the hiker is seldom more than a day's hike from the road, the sense of being in wilderness is strong."

Tri-Composite Criteria

Biological	Soils and Geology	Management
Wetlands & Wetlands Buffers 120'	Soils Risk for Recreation (Erosion)	Communication and Management Sites
Riparian: streams, open water, buffers Fish 120', Non-fish 50', Unknown 25'	Areas with High Potential for Landslides/Unstable Slopes	Rock Sources (existing and future)
Salmonids and Fish Habitat Informational Only **	Slope Percentage	Utility Easements
Deer & Elk Winter Range	100 - Year Flood Plains	Land Adjacent to Other Properties
Deer & Elk Calving/fawning range May 15 - June 15 Buffer 300 meters	Poorly Drained Soils	Wells and Water Sources
Sensitive, Threatened & Endangered Species (plants & animals)**	Areas with High Potential for Avalanche (Cabin Creek)	Riparian Restoration Areas
High Quality or Rare Plant Communities	Areas that have Moved in Previous Landslides	Cultural and Archeological Resources
Northern Spotted Owl / Northern Goshawk (March - August)		
Large Carnivores - Gray Wolf ** March 15 - June 15		** Items Not Shown on Map

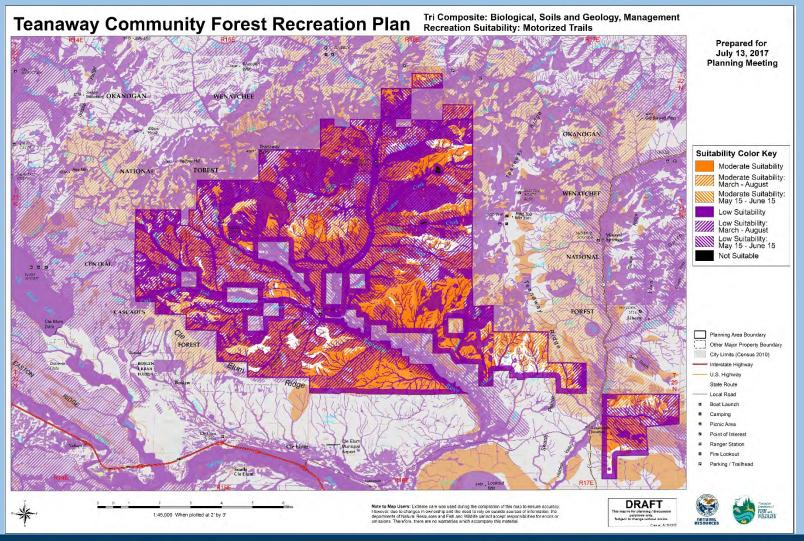


Non motorized Trails



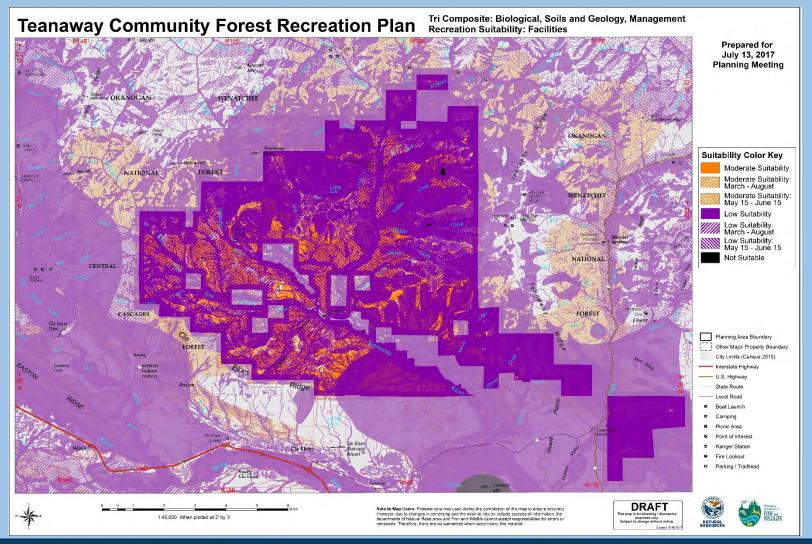


Motorized Trails

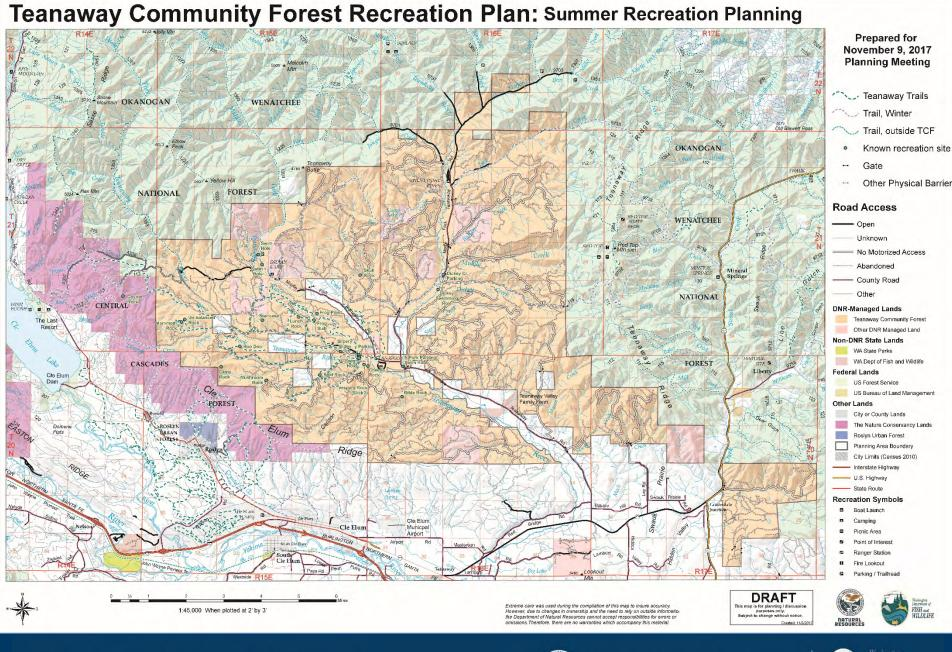




Facilities











Teanaway Community Forest Recreation Survey

July 24 - August 24, 2017










2682 Total Responses

Powered by SurveyMonkey




Field Trips

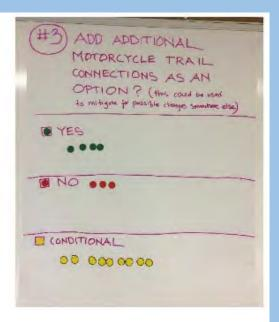
- Winter recreation
- Unique rock formations
- What does the purple stuff look like?
- USFS multi-use trails
- Camping areas and river access
- User interaction and enforcement





Motorcycle Use Discussion












Same Process as Winter Concepts















Summer Recreation Concept Mapping

- 10-15 year vision
- Community Forest
- Dual use with winter recreation
- Balance goals of Teanaway Community Forest
- Map, list and describe concepts
- Be Creative