Teanaway Community Forest Recreation Planning





Agenda

•Learn about:


Teanaway Community Forest

•Understand:

Recreation planning process

•Provide input:

- Listening Stations
 - Recreation suitability
 - Recreation concepts
 - Winter
 - Summer
 - Project implementation
 - Environmental education
 - Commercial recreation
 - Guides and events
 - Camping

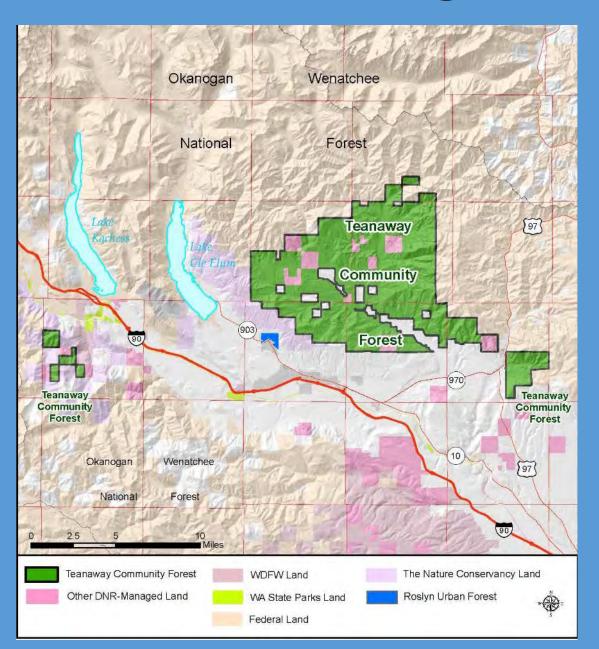




Teanaway Community Forest



Planning Area Map





Teanaway Community Forest ... a collaborative partnership



Teanaway Community Forest

- Legislative purchase
 - October 2013
- Yakima Basin Integrated Plan
- DNR owns the land
- WDFW holds a conservation easement



DNR and WDFW are committed to a joint decision-making process





Teanaway Community Forest Legislative Direction

In approving the Teanaway purchase, lawmakers directed DNR and WDFW to:

- Protect and enhance the water supply and protect the watershed
- Maintain working lands for forestry and livestock grazing while protecting watershed functions and habitat
- Provide recreational opportunities consistent with watershed protection
- Conserve and restore fish and wildlife habitat
- Support a strong community partnership in ongoing land management







Teanaway Community Forest Advisory Committee

- Back Country Horsemen of WA
- Local Community Members
- Evergreen Mountain Bike Alliance
- Friends of the Teanaway
- Kittitas County Commissioners
- Kittitas County Field & Stream Club
- Mountain to Sound Greenway Trust
- Neighboring landowners


- Off-road vehicle interests
- The Nature Conservancy
- The Wilderness Society
- Washington Department of Ecology
- Washington Trails Association
- WA State Snowmobile Association
- Yakama Nation
- Yakima Basin Integrated Plan Partner






Teanaway Community Forest Management Plan

- Completed May 2015
- Direction for 5 Goals
- 15 public Advisory Committee meetings
- 3 open houses
- More than 1,600 online comments
- Public SEPA review







Management Plan Recreation Objectives

- Develop a recreation plan for the forest
- Evaluate motorcycle use within the recreation planning process
- Provide a sustainable network of safe, enjoyable recreational trails
- Provide recreation opportunities and facilities that are consistent with watershed protection
- Maintain existing partnerships and establish new collaborations between public agencies, user groups, and citizen volunteers
- Establish a consistent enforcement and education presence



Purpose of Recreation Planning

- Develop objectives for managing recreation for next 10-15 years
- Determine what types of recreation will be provided in the Community Forest and where
- Identify opportunities for connections across the landscape
- Identify partnerships and volunteer opportunities
- Establish priorities for implementing the plan







Recreation Planning Goals

Teanaway Specific:

 To maintain and where possible expand recreational opportunities consistent with watershed protection, for activities such as hiking, fishing, hunting, horseback riding, camping, birding, and snowmobiling.

General:

- Resource protection
- High-quality recreation experience
- Public safety





Recreation Planning Committee

Estimated 12 meeting timeframe

Data Gathering

Assessment

- Biological Data
- Soils/ Geology Data
- Management Data
- Field Visits
- Field Inventory of Current Use
- Public Input
- Recreation Trends
- User Survey
- Adjacent Land Uses& opportunities
- Community Input

- Land Suitability Analysis
- Field Visits
- Issue Sorting from:
 - Survey Results
 - Public Meeting
 - Committee Input
 - Ongoing Public Input
- Evaluate Costs of Capital
- Development & Maintenance

Recommendations

- Committee Brainstorming
- Preliminary Recommendations
- Develop/Review Draft Recreation Concept Plans
- Prioritize ImplementationTimeline
- Final Concept Plan
- Committee Recommendation





Planning Process

- Seven Phases
- TCF Advisory Committee
- Recreation Land Suitability
- Typical process
 - 12 meetings

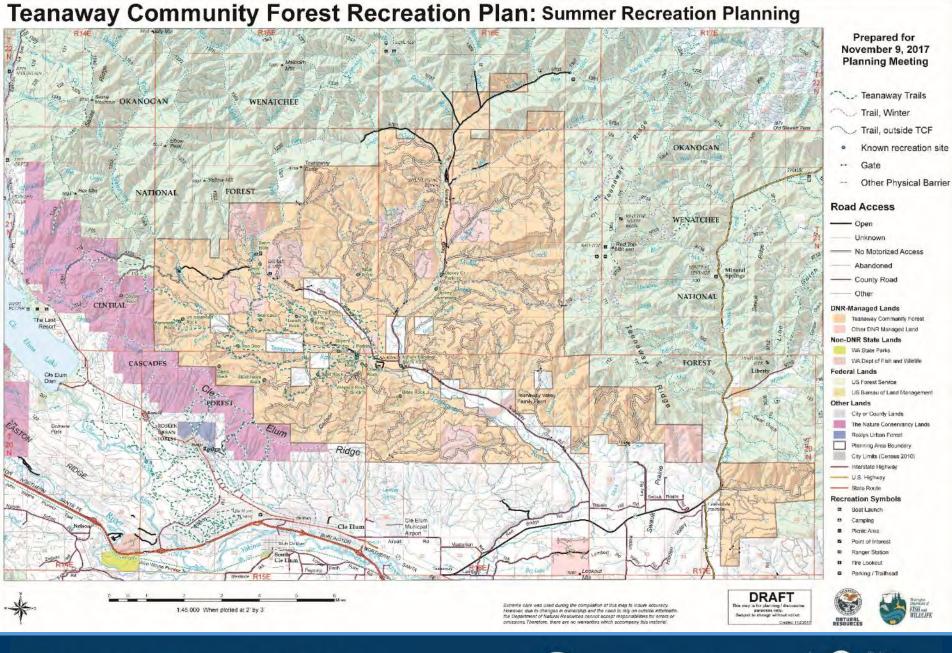
Phase 1	PRE-PLANNING						
	Determine the need and scope, project team, stakeholder involvement plan, and data collection needs						
Phase 2	INVENTORY/ LAND SUITABILITY						
	Determine the land suitability and planning context for the project						
Phase 3	RECREATION INVENTORY/ PUBLIC INVOLVEMENT						
	Determine public issues and concerns, hold public meetings, collect recreation field data, user surveys						
Phase 4	ASSESSMENT						
	Determine the 'BIG IDEA', or management concept for the planning area (what are we going to do where?)						
Phase 5	ALTERNATIVE(S)						
	Determine and describe the preferred alternative for the project (how and to what degree we provide recreation?)						
Phase 6	SEPA & COMMUNICATIONS						
	SEPA is conducted, plan is editted and formatted for publication						
Phase 7	ADOPTION						
	Plan is adopted by the agency						





Recreation Land Suitability

Biology Maps guide recreation planning efforts Soils Geology Teanaway Community Forest Recreation Plan Biological Composite Recreation Sultability: Non-motorized Trails Management uitability Color Key Other Migar Property Blour







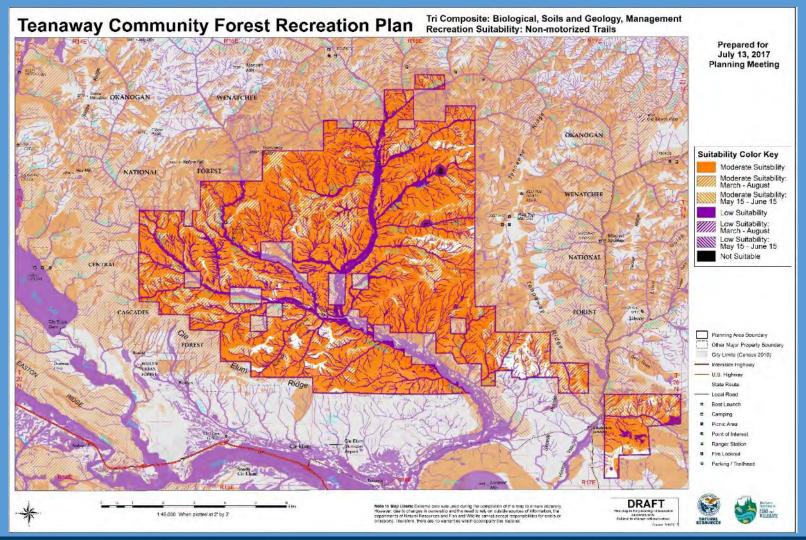
Recreation Land Suitability

Tri-Composite Criteria

Biological	Soils and Geology	Management				
Wetlands & Wetlands Buffers 120'	Soils Risk for Recreation (Erosion)	Communication and Management Sites				
Riparian: streams, open water, buffers Fish 120', Non-fish 50', Unknown 25'	Areas with High Potential for Landslides/Unstable Slopes	Rock Sources (existing and future)				
Salmonids and Fish Habitat Informational Only **	Slope Percentage	Utility Easements				
Deer & Elk Winter Range	100 - Year Flood Plains	Land Adjacent to Other Properties				
Deer & Elk Calving/fawning range May 15 - June 15 Buffer 300 meters	Poorly Drained Soils	Wells and Water Sources				
Sensitive, Threatened & Endangered Species (plants & animals)**	Areas with High Potential for Avalanche (Cabin Creek)	Riparian Restoration Areas				
High Quality or Rare Plant Communities	Areas that have Moved in Previous Landslides	Cultural and Archeological Resources				
Northern Spotted Owl / Northern Goshawk (March - August)						
Large Carnivores - Gray Wolf ** March 15 - June 15		** Items Not Shown on Map				

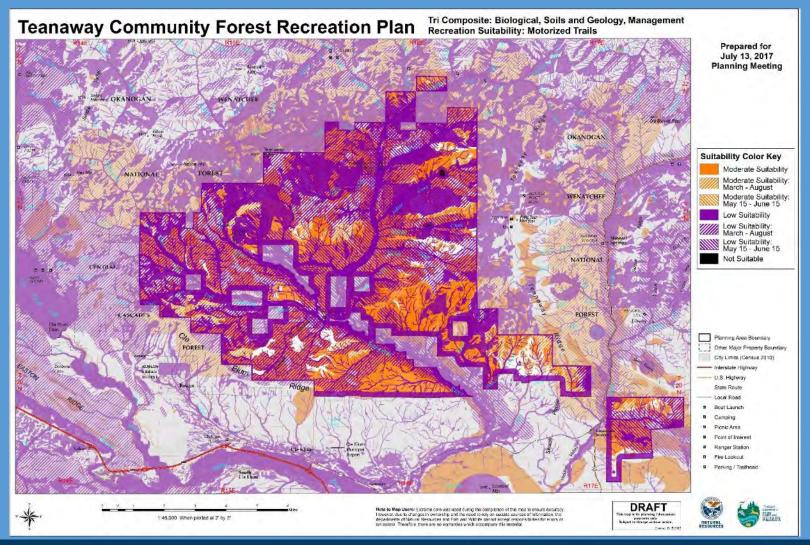


Non Motorized Trails



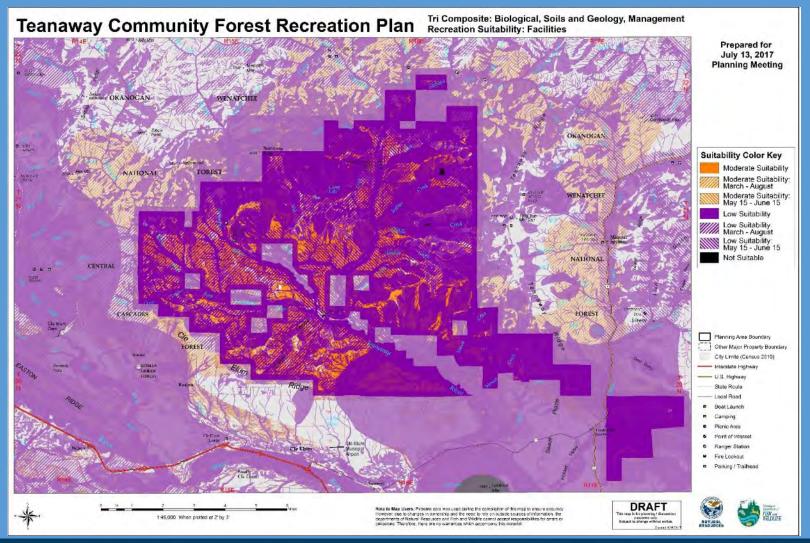


Motorized Trails



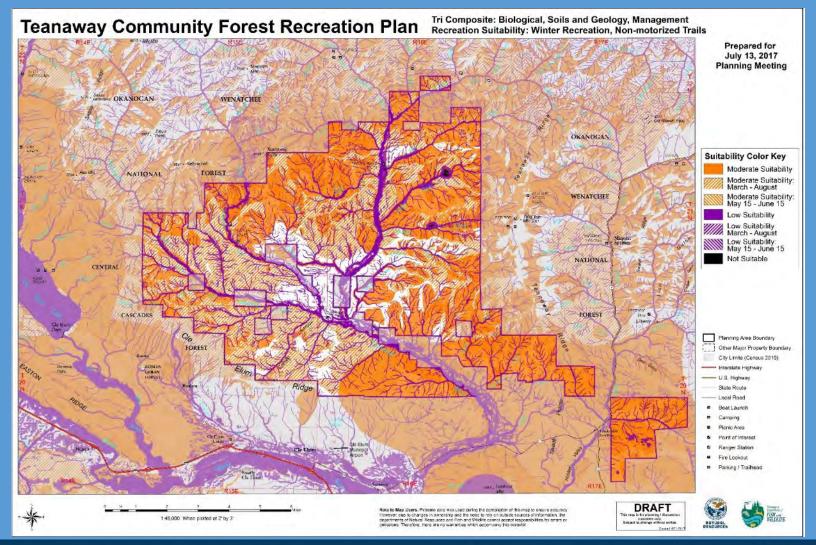


Facilities



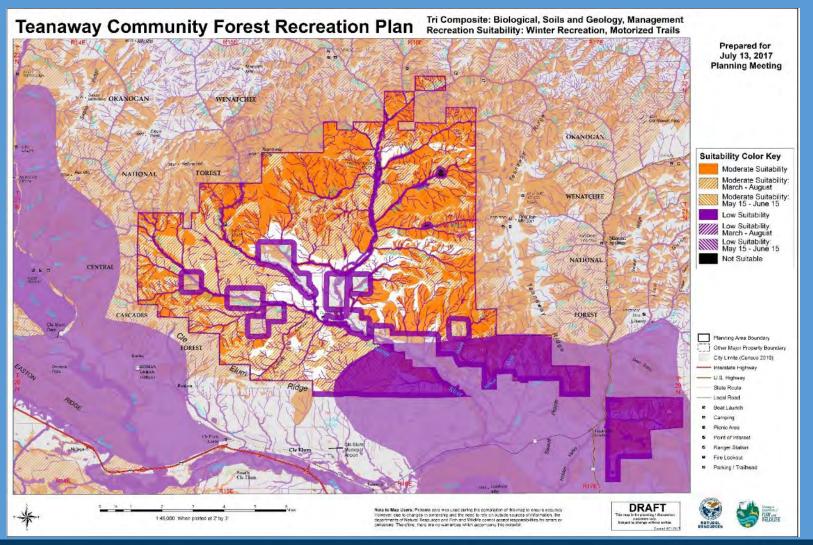


Winter - Non Motorized Trails





Winter - Motorized Trails





Field Trips

- Winter recreation
- Unique rock formations
- What does the purple stuff look like?
- USFS multi-use trails
- Camping areas and river access
- User interaction and enforcement



Committee Member Presentations

- Winter recreation
- TNC Central Cascades
- Equestrian
- Trout
- Kittitas Environmental Network
- Hunting, birding, fishing
- Mountain bicycle survey
- Motorcycle use
- Infrastructure
- Forest neighbors
- Forest history
- Hiking history




Teanaway Community Forest Recreation Survey

July 24 - August 24, 2017

2682 Total Responses

Powered by SurveyMonkey

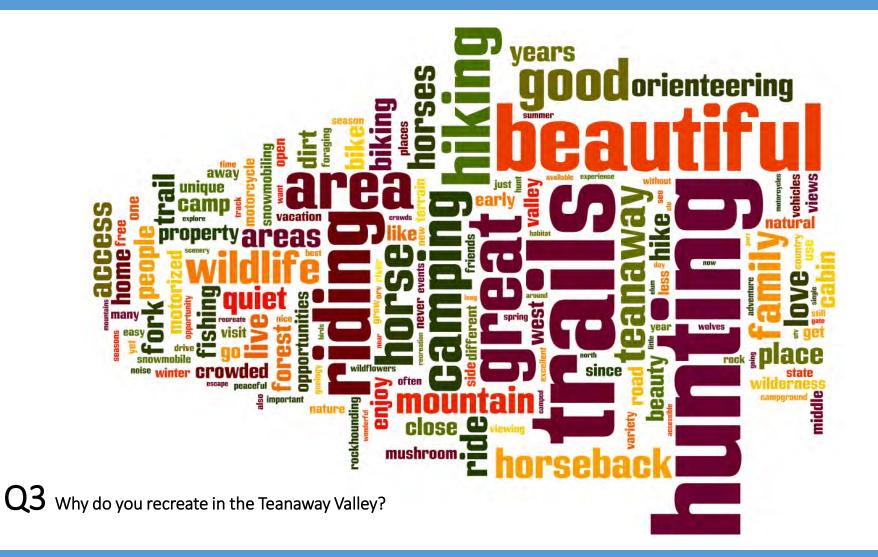


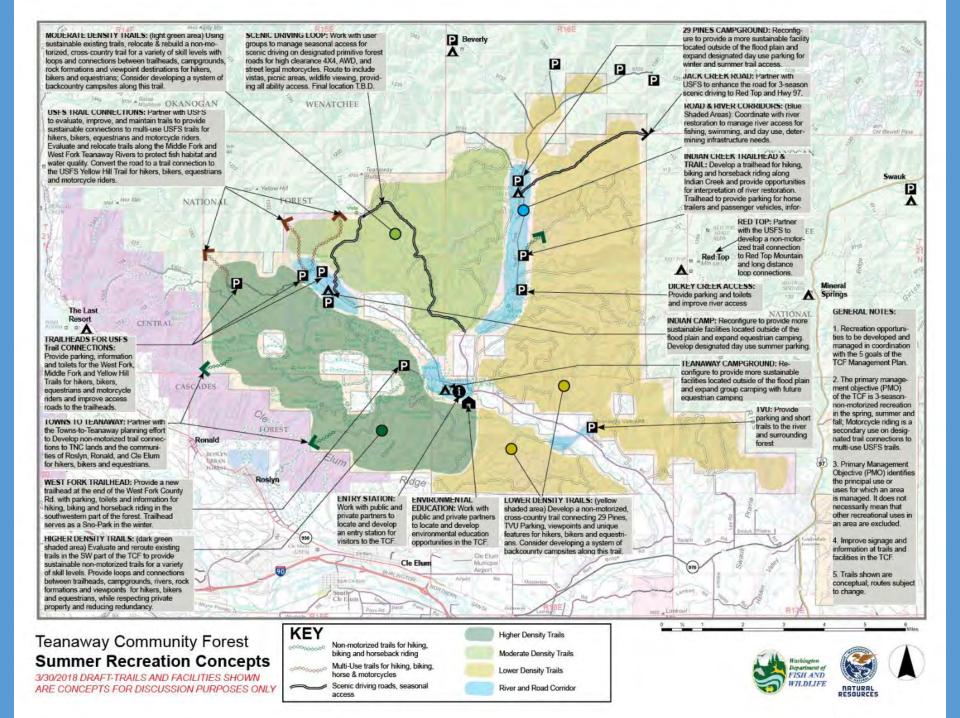


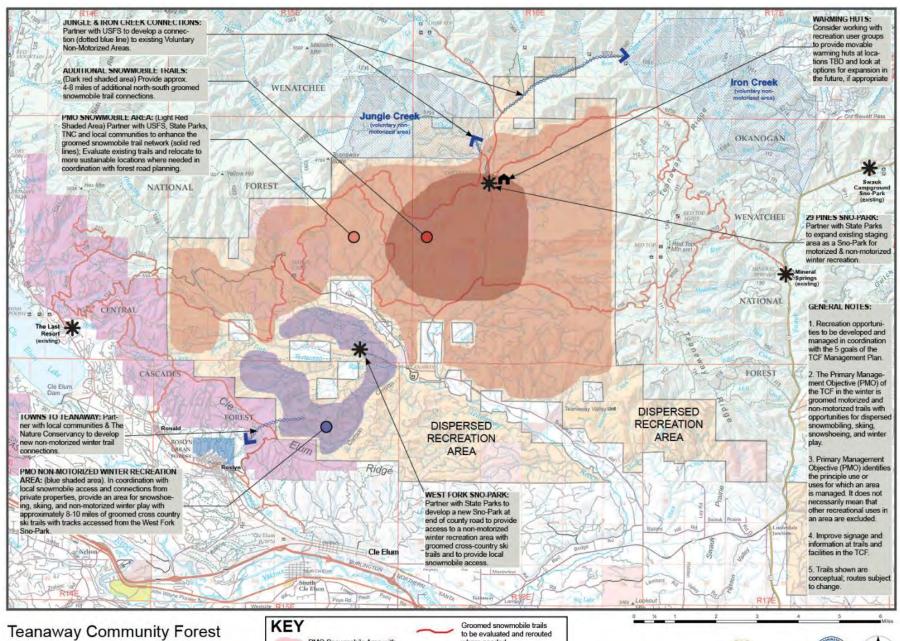












Winter Recreation Concepts

03/30/218 DRAFT-TRAILS AND FACILITIES SHOWN ARE CONCEPTS FOR DISCUSSION PURPOSES ONLY PMO Snowmobile Area with groomed trails.



where needed Snowmobile trail sections to be rerouted

Non-motorized connections for skiing and snow shoeing







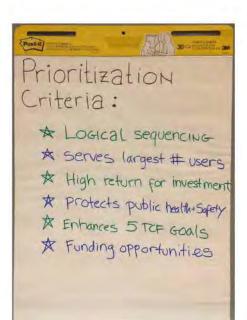
Teanaway Community Forest

March 8, 2018 Meeting Recreation Planning Committee

Prioritization DOT EXERCISE

(Winter and Summer Recreation)

- Priority 1
- Priority 2
- Priority 3
- Priority 4



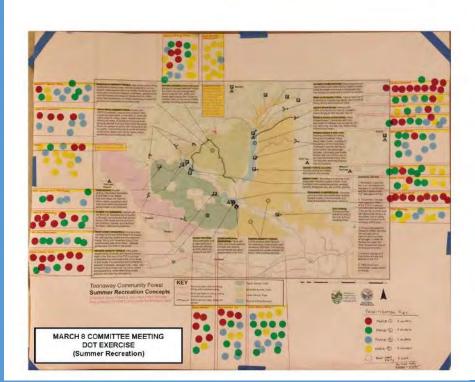
Dot Exercise - SCORING

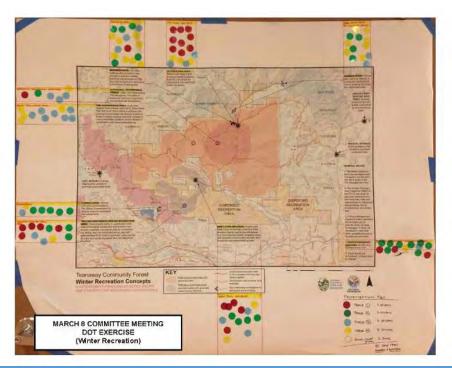
March 8, 2018 Committee Meeting

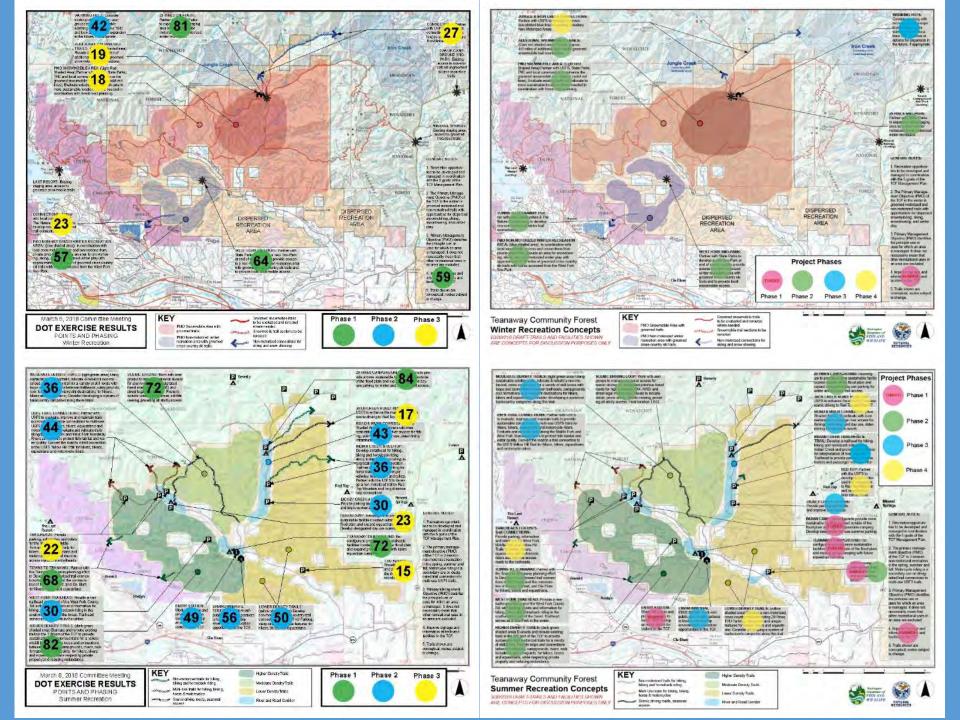
Project	Red Gots (Spoints)	No. Dots	Red Sub T	Green Dots (4 points)	No.	Green Sub T	Blue Dots (2 points)	No. Dots	Blue Sub T	(I point)	No. Dots	Yellow Sub T	Total Points	Phase
Summer Map	(E points)	Dista	300	in brough	Deta	July 1	12 pontes	Locate	Jul. 1	la bemiel	DUL	July	- Gillia	
Moderate Censity Trails	8	- 1	- 8	- 4	4	35	2	- 5	30	3.	- 2	- 2	36	11
USPS Trail connections	8	4	32	4	0	.0	2	6	12	1	0	D	44	- 11
USPS Trail Trailheads	B	1	8	4	2	8	2	3	- 6	1	0	0	22	100
Inwasta Teanaway (Summer)	R	7	56	.4	3	12	2	0	0	3	. 0	1.0	68	
West Fork Trailhead	18	1	8	4	5	20	2	1	2	1	0	0	30	- 11
Higher Density Traffs	8	9	72	4	2	8	2	- 1	1 2	3	0	0	82	
Entry Station	8	5	40	4	7	8	2	0	0	3	1	- 1	49	-
Environmental Education		4	32	4	3	12	2	- 5	10	1	- 2	2	56	- 10
Lower Density Trails	8	D	0	4	9	36	- 2	5	10	1	- 4	- 4	50	- 11
TVU Parking	8	0	0	4	1	4	2	3	5	1	5	5	15	(11)
Teanaway Campground	F	- 9	72	4	- 0	0	2	- 0	- 0	3.0	. 0	-0	72	
Indian Camp	8	1	8	4	3	- 12	2	0	0	1	3	3	23	101
Dickey Creek Access	8	1	8	4	.5	20	2	.0	. 0	.1	5	2	30	- 11
Indian Creek & Red Top	6	1	- 8	4	- 4	16	2		32	1	. 0	0	36	- 10
Road & River corridors	8	3	2.4	- 4	. 3	12	2	- 3	- 5	3	- 3		43	- 11
lack Creek Road	8	1	8	4	1	- 4	2	2	4	1	- 2	3	17	111
29 Pines Campground	8	10	80	4	1	- 4	2	0	0	. 1	0	D	84	
Scheic Driving Loope	8	5	40	4	4)8	- 2	4	- 8	3	8	8	72	
Winter Map														
Additional Snowmobile Trails	g	1	.8.	4	1	4	2	3	6	1	7	1	19	m
PMO Snowmobile Area	8	0	a	4	0	D	2	7	14	1	4	4	18	10
Towns to Teanaway (Non-Moto Winter)	8	.0	0	4	9	20	2	- 1	- 2	1	3	1	23	- 810
PMO Non-Motorized Winter Area	8	- 5	40	4	3	12	2	2	- 4	- 1	1	3	57	
West Fork Sno-Park	6	5	40	4	4	15	2	3	6	1	2	7	64	
Information & Signs	8	3	24	4	8	32	2	1	2	1	- 1	Y	59	
Connections to USFS Non-Moto Areas	8	0	0	4	-4	18	2	2	- 4	1	7	7	27	101
29 Pines Sno-Park	B	9	72	4	9	П	2	E	9	1	3	3	81	
Warming Huts	8	1	8	4	- 5	20	7	3	S	3	8	8.	42	- 11

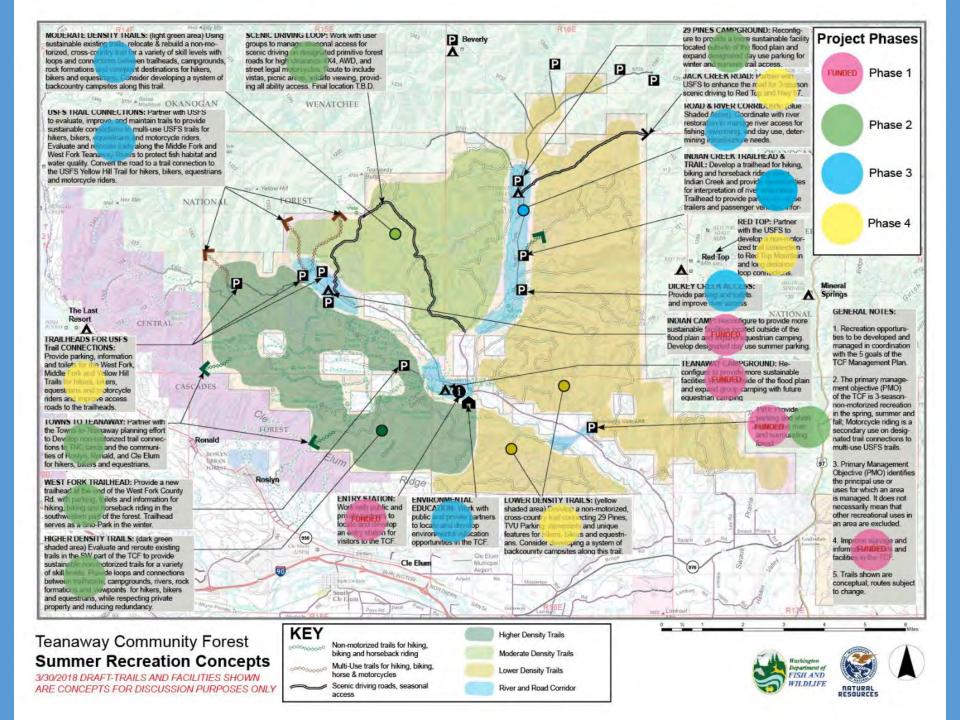
Note: 4305 Road Connection, Jack Ridge Trail, and Liars Prairie Connection have been taken off of projects list and map because of feasibility and easement issues that were discussed during the meeting. 9 Phase I

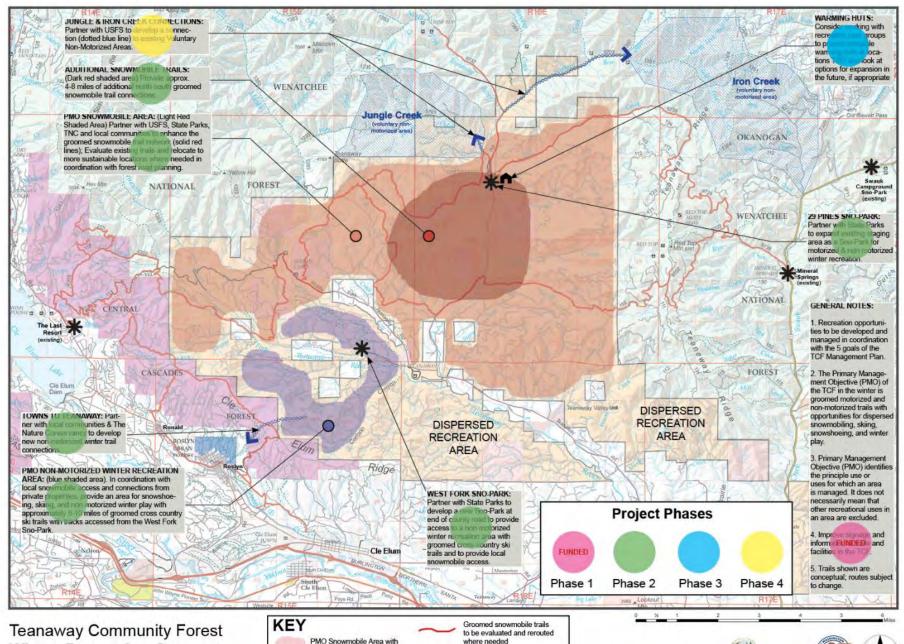
8 Phase III












Winter Recreation Concepts

03/30/218 DRAFT-TRAILS AND FACILITIES SHOWN ARE CONCEPTS FOR DISCUSSION PURPOSES ONLY groomed trails.



Snowmobile trail sections to be remuted

Non-motorized connections for skiing and snow shoeing







hase 1

se 2

Teanaway Community Forest: Project Implementation Phases

Currently Funded Projects

ENTRY STATION: Work with public and private partners to locate and develop an entry station for visitors to the TCF

TEANAWAY CAMPGROUND: Reconfigure campground to provide more sustainable facilities located outside of the river flood plain; Expand group camping with future equestrian camping.

INDIAN CAMP: Reconfigure campground to provide more sustainable facilities located outside of the river flood plain; Expand equestrian camping; Expand designated day-use parking.

SIGNAGE & INFORMATION: Improve signage and information at trails and facilities in the TCF.

TVU: Provide parking for non-motorized recreation

Phase 2 Projects

TOWNS TO TEANAWAY: Partner with Towns-to-Teanaway to develop non-motorized trail connections to TNC lands and the communities of Roslyn, Ronald, and Cle Elum for summer and winter recreation.

WEST FORK TRAILHEAD: Provide a new trailhead at the end of the West Fork County Rd, with parking, toilets and information for hiking, biking and horseback riding in the southwestern part of the forest.

HIGHER DENSITY TRAILS: (dark green shaded area) Evaluate and reroute existing trails in the SW part of the TCF to provide sustainable non-motorized trails for a variety of skill levels. Provide loops and connections between trailheads, campgrounds, rivers, rock formations and viewpoints for hikers, bikers and equestrians, while respecting private property and reducing redundancy.

29 PINES CAMPGROUND: Reconfigure and relocate portions of campground to provide more sustainable facilities located outside of the river flood plain

29 PINES TRAILHEAD: Expand designated day use parking for winter and summer trail access with toilets and information.

29 PINES SNO-PARK: Partner with State Parks to expand and manage existing staging area as a Sno-Park for motorized & non-motorized winter recreation.

PMO SNOWMOBILE AREA: (Red Shaded Area) Partner with USFS, State Parks, TNC and local communities to enhance the groomed snowmobile trail network in the northern part of the forest; Evaluate existing trails and relocate to more sustainable locations where needed in coordination with forest road planning. Provide approx. 4-8 miles of additional north-south groomed snowmobile trail connections to improve gooming efficiency.

WEST FORK SNO PARK: Partner with State Parks to manage the trailhead as a SNO-Park during the winter to provide access to the PMO non-motorized winter recreation area and to provide local snowmobile access

PMO NON-MOTORIZED WINTER RECREATION AREA: (Blue shaded area). In coordination with local snowmobile access and connections from private properties, provide an area for snowshoeing, skiing, and non-motorized winter play in the southwestern part of the forest, with approximately 8-10 miles of groomed cross country ski trails with tracks accessed from the West Fork Sno-Park.

TVU: Provide trails accessed from parking area to the river and surrounding forest, Provide toilets and information near the parking area.

TEANAWAY SCENIC DRIVING LOOP: Work with user groups to manage seasonal access for scenic driving on designated primitive forest roads for high clearance 4X4, AWD, and street legal motorcycles. Route to include vistas, picnic areas, wildlife viewing, providing all ability access. Final location T.B.D.

Phase 3 Projects

ENVIRONMENTAL EDUCATION: Work with public and private partners to locate and develop environmental education opportunities in the TCF

ROAD & RIVER CORRIDORS; (Blue Shaded Areas): Coordinate with river restoration to manage river access for fishing, swimming, and day use, determining infrastructure needs.

DICKEY CREEK ACCESS: Provide parking and toilets and improve river access

INDIAN CREEK TRAILHEAD AND TRAIL: Develop a trailhead for hiking, biking and horseback riding along Indian Creek, and provide opportunities for interpretation of river restoration. Trailhead to provide parking for horse trailers and passenger vehicles, information and toilets.

WARMING HUTS: Work with recreation user groups to provide movable warming huts at locations TBD and look at options for expansion in the future, if appropriate.

USFS TRAIL CONNECTIONS: Partner with USFS to evaluate, improve, and maintain sustainable connections to multi-use USFS trails for hikers, bikers, equestrians and motorcycle riders. Evaluate and relocate trails along the Middle Fork and West Fork Teanaway Rivers to protect fish habitat and water quality. Convert the road to a trail connection to the USFS Yellow Hill Trail for hikers, bikers, equestrians and motorcycle riders.

MODERATE DENSITY TRAILS: (light green area) Using sustainable existing trails, relocate & rebuild a non-motorized, cross-country trail for a variety of skill levels with loops and connections between trailheads, campgrounds, rock formations and viewpoint destinations for hikers, blkers and equestrians; Consider developing a system of backcountry campsites along this trail.

Phase 4 Projects

JACK CREEK ROAD: Partner with USFS to enhance the road for 3-season scenic driving to Red Top and Highway 97.

RED TOP CONNECTION: Partner with the USFS to develop a non-motorized trail connection from TNC to Redtop and long distance loop connections.

LOWER DENSITY TRAILS: (yellow shaded area) Develop a non-motorized, cross-country trail connecting 29 Pines, TVU Parking, viewpoints and unique features for hikers, bikers and equestrians. Consider developing a system of backcountry campsites along this trail.

TRAILHEADS FOR USFS TRAIL CONNECTIONS: Provide parking, information and toilets for the West Fork, Middle Fork and Yellow Hill Trails for hikers, bikers, equestrians and motorcycle riders and improve access roads to the trailheads.


WINTER JUNGLE & IRON CREEK CONNECTIONS: Partner with USFS to develop connections to existing Jungle Creek and Iron Creek Voluntary Non-Motorized Areas.

564

Next Steps

April - September

- May 10th Advisory committee meeting
- Draft plan writing
- SEPA review
- Community meeting
- Update plan
- Agency adoption





Listening Stations

- Recreation land suitability
- Recreation concepts
 - Winter
 - Summer
- Project implementation
- Environmental education
- Commercial recreation/guides/events
- Camping





Teanaway Community Forest Recreation Planning

