Teanaway Community Forest Recreation Plan Recreation Land Suitability

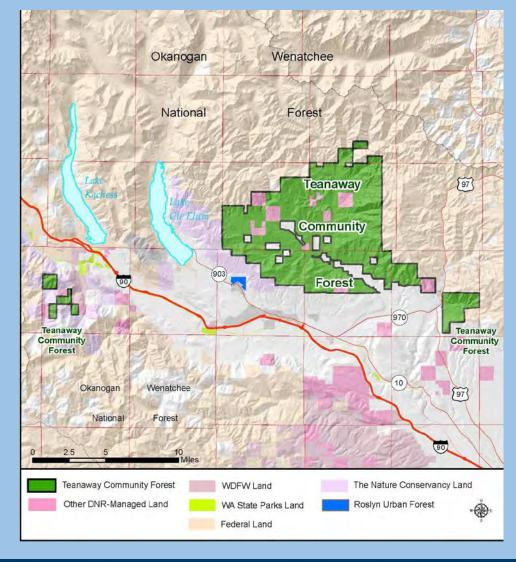








Planning Area Map









Recreation Land Suitability

Identify and map areas with long- term limiting factors that affect recreation planning

Biological Criteria

Soils & Geologic Criteria





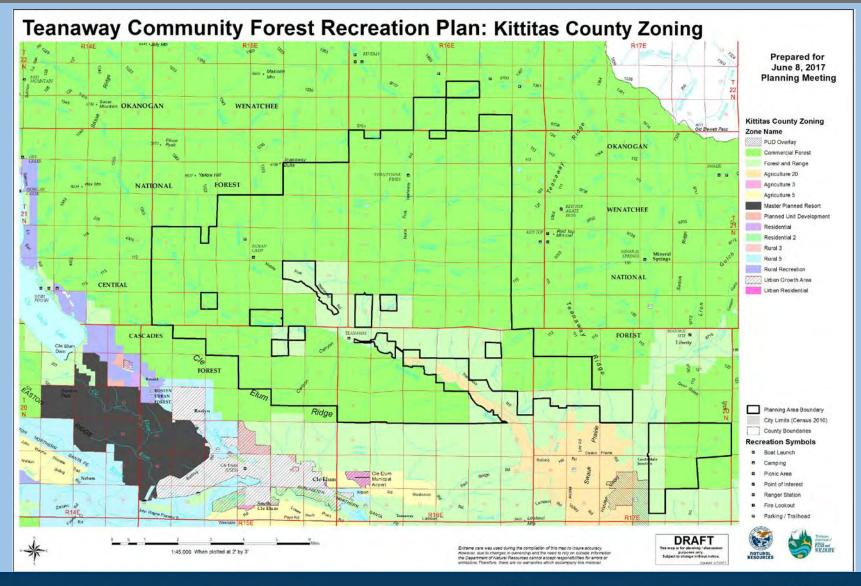


Overview

- 1) Context
 - o Zoning
 - Adjacent Public Lands and Management Designations
 - Leases and Contracts
 - o Road Access
- 2) Management criteria and reference layers
- 3) Suitability matrix
- 4) Composites of information by type



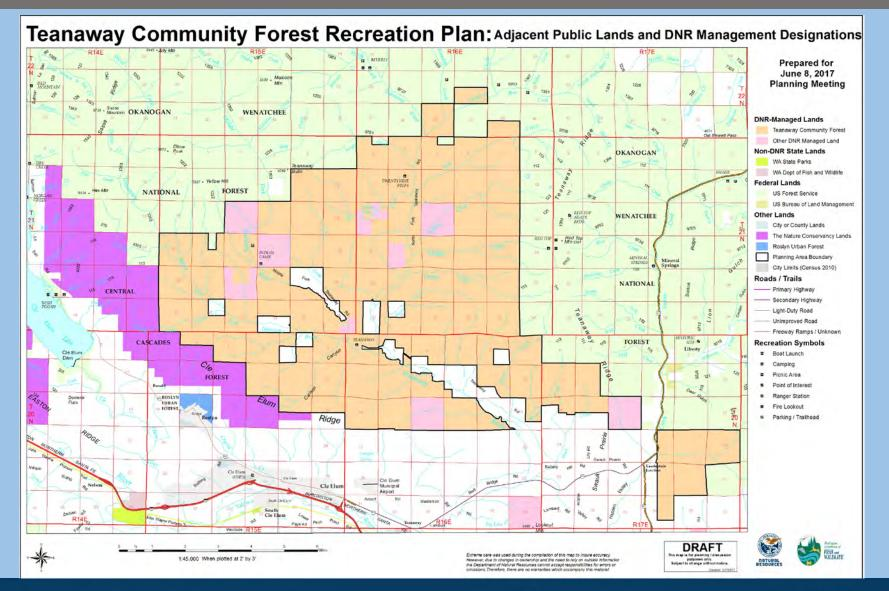




Teanaway Community Forest



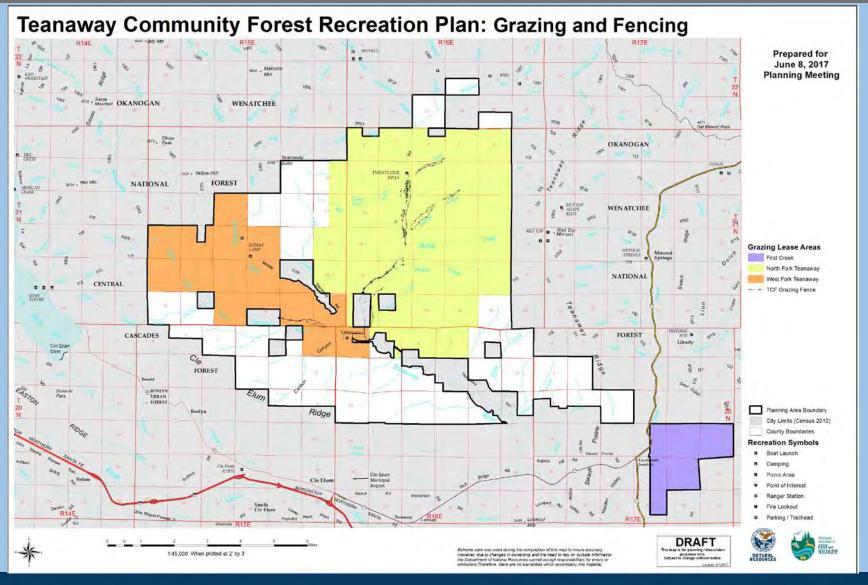




Teanaway Community Forest



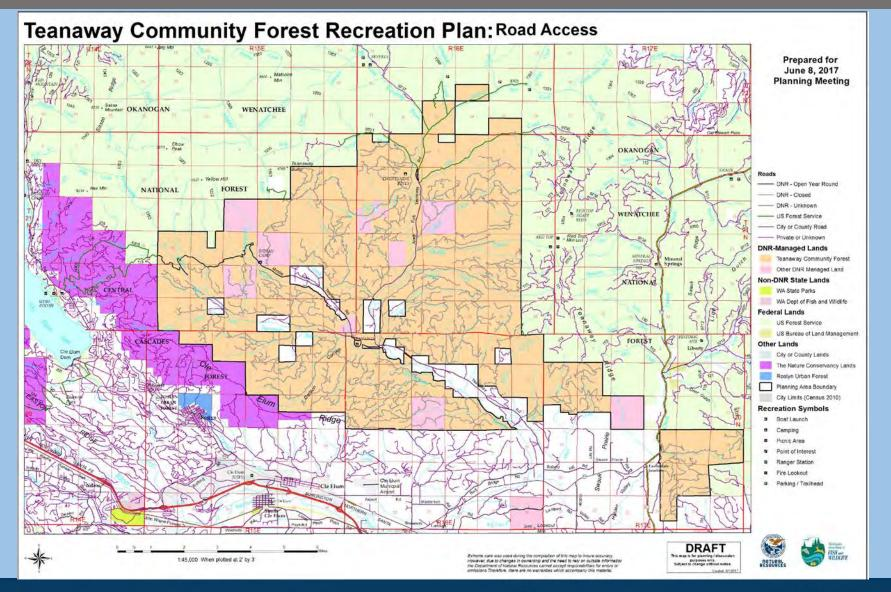




Teanaway Community Forest



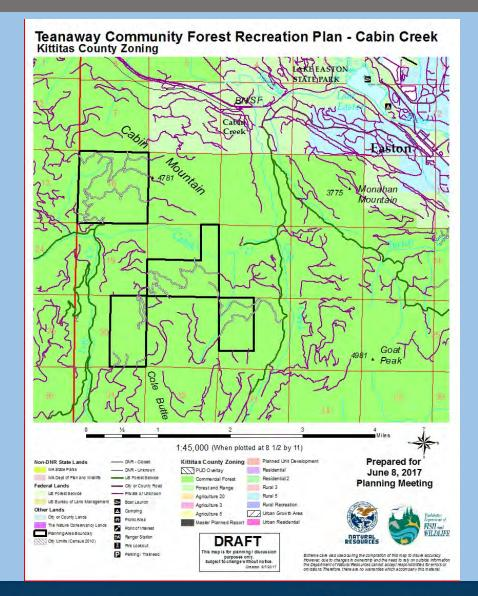




Teanaway Community Forest



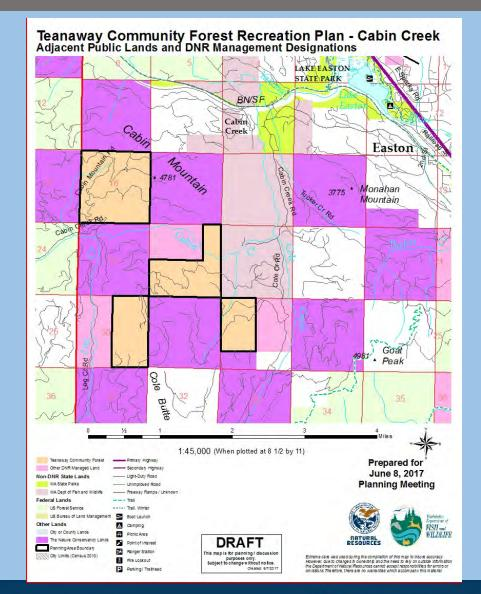




Teanaway Community Forest



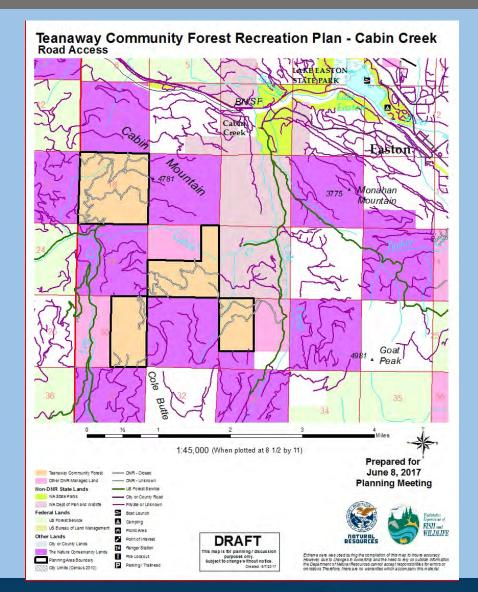




Teanaway Community Forest







Teanaway Community Forest





Terms for Management Suitability

<u>Low Suitability</u> = Areas with long-term considerations. These primarily include social/political concerns and areas with leases/easements

<u>Moderate Suitability</u> = Areas where less mitigation and potential for impact exists compared to low suitability







Management Criteria

- Communication and Management Sites
- Rock Sources (existing and future)
- Utility Easements
- Land Adjacent to Other Properties
- Wells and Water Sources
- Riparian Restoration Areas
- Cultural and Archeological Resources

*These project-scale considerations are not intended to replace site specific project analysis. This list is based on information available to date.







Teanaway Recreation Plan - Management Suitability Matrix				
MANAGEMENT CRITERIA - LONG TERM CONSIDERATIONS				
	Non-Motorized Trails	Motorized Trails	Facilities	
Communication and Management Sites	Low Suitability within 300' Communication Sites Low Suitability within 200' Management Sites	Low Suitability within 300' Communication Sites Low Suitability within 200' Management Sites	Low Suitability within 1000' Communication Sites Low Suitability within 200' Management Sites	
Rock Sources (existing and future)	Not Suitable on site and within clearing limits Low Suitability within 500'	Not Suitable on site and within clearing limits Low Suitability within 500'	Not Suitable on or within clearing limits Low Suitability within 1000' if blasting occurs, management access, etc.	
Utility Easements	Low Suitability within Utility leased areas	Low Suitability within Utility leased areas	Low Suitability within Utility leased areas	
Land Adjacent to Other Properties	Low Suitability 200'	Low Suitability - 200' Forest Land Low Suitability - 900' Residentia	Low Suitability 900'	
Wells and Water Sources	Consult with Municipality	Consult with Municipality	Consult with Municipality	
Riparian Restoration Areas	Moderate Suitability	Low Suitability	Low Suitability	
Cultural and Archeological Resources	Low Suitability	Low Suitability	Low Suitability	

Definitions

Low Suitability = Areas with long-term limiting factors. These primarily include social/political concerns and areas with leases/easements


Moderate Suitability= Areas where less mitigation and potential for for concern exists compared to low suitability







Communication and Management Sites



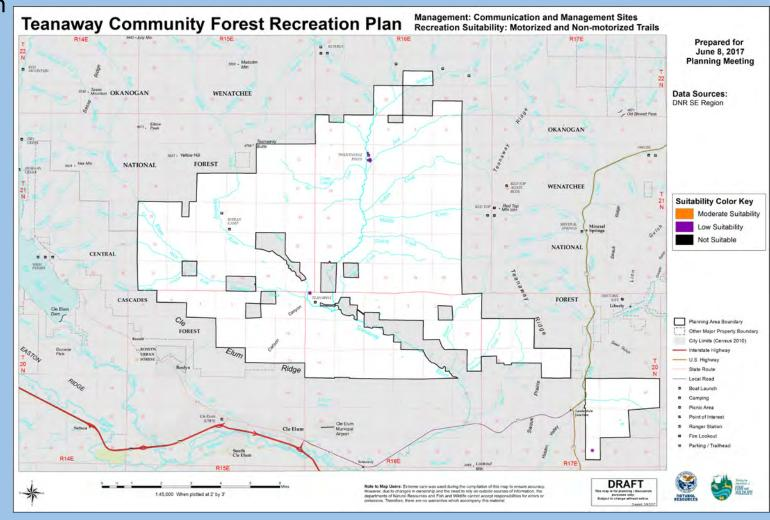






Communication and Management Sites:

Trails

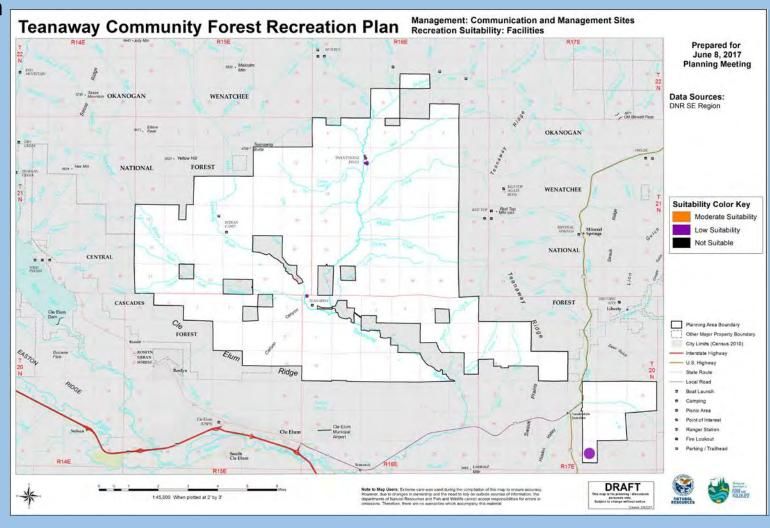


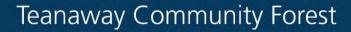




Communication and Management Sites:

Facilities










Rock Sources (existing and future)



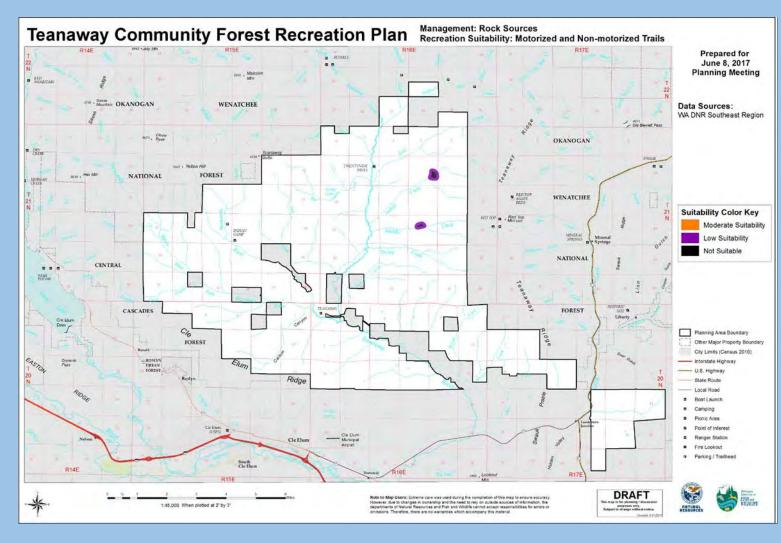






Rock Sources (existing and future):

Trails

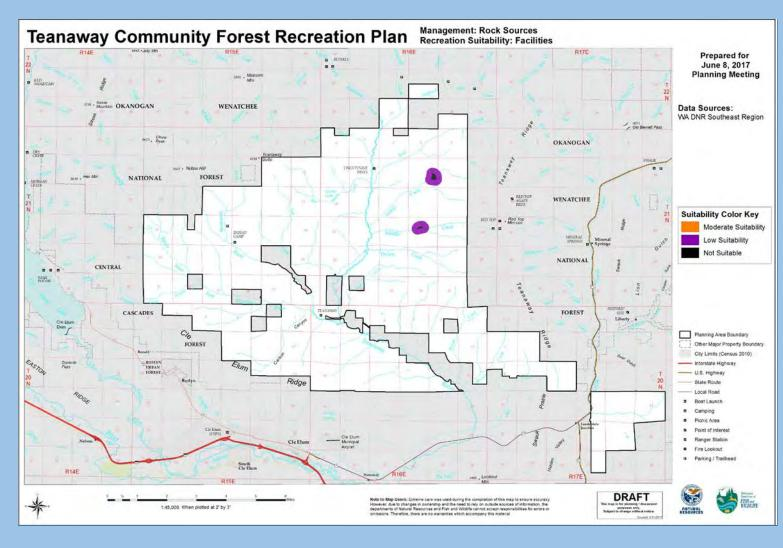






Rock Sources (existing and future):

Facilities







Land Adjacent to Other Properties

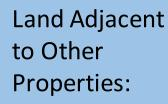




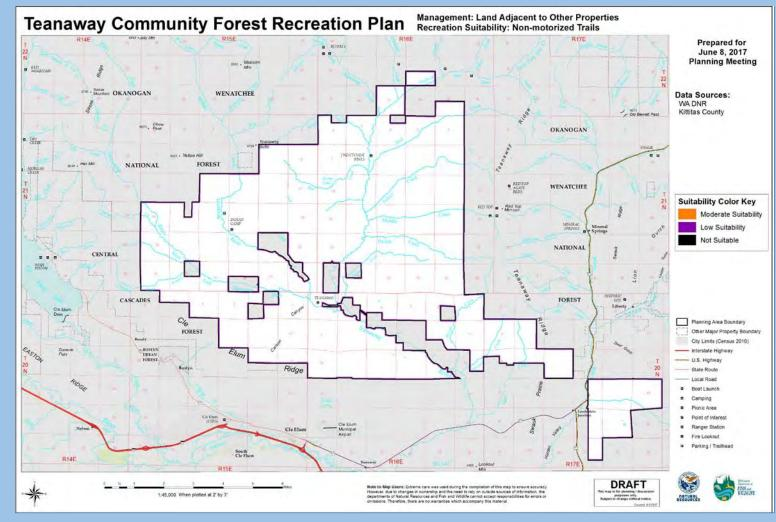








Nonmotorized Trails

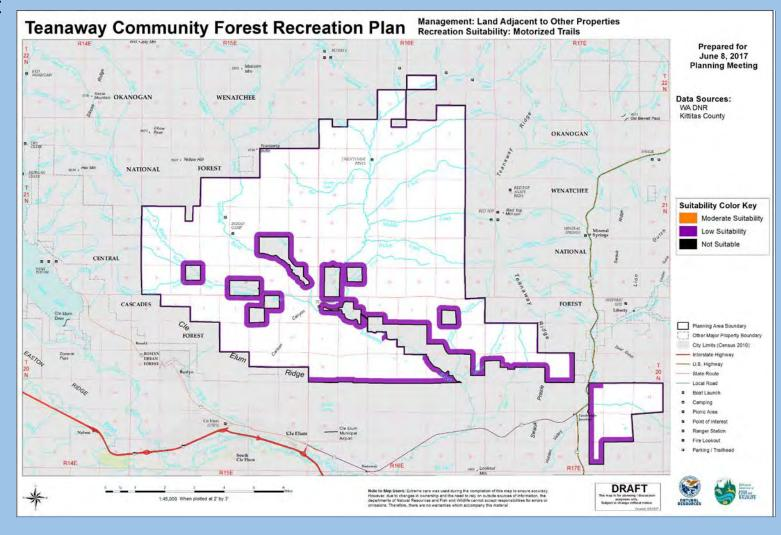






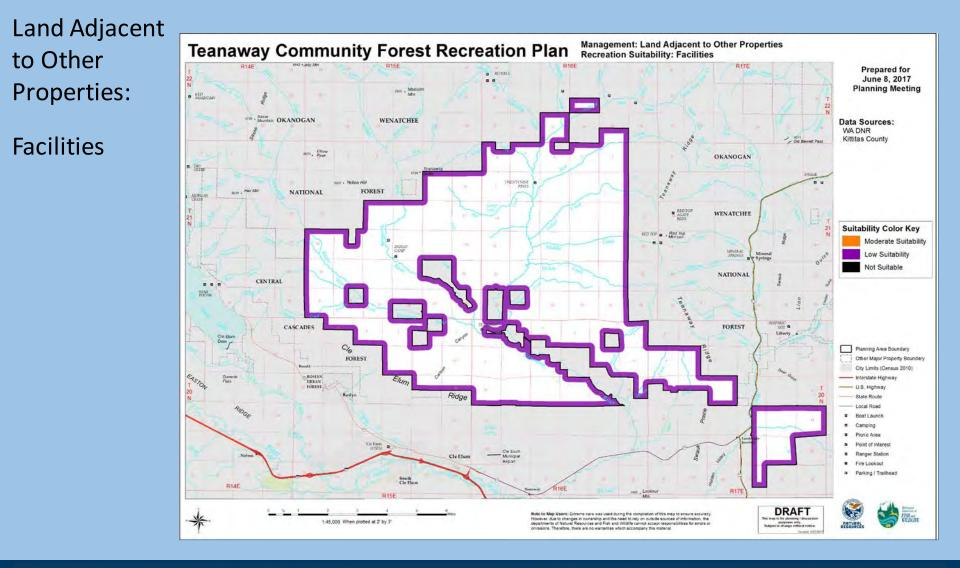


Motorized Trails



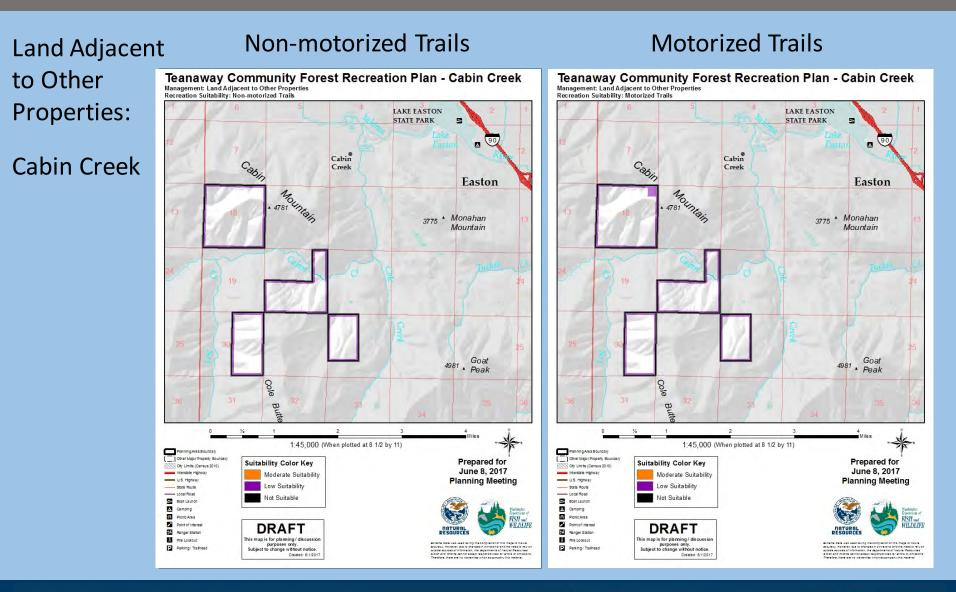












Teanaway Community Forest

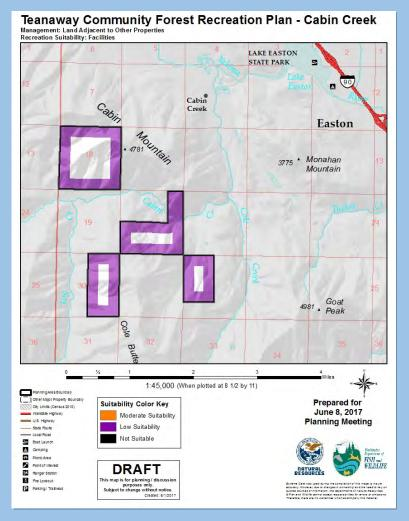




Land Adjacent to Other Properties:

Cabin Creek

Facilities



Teanaway Community Forest





Wells and Water Sources










Riparian Restoration Areas





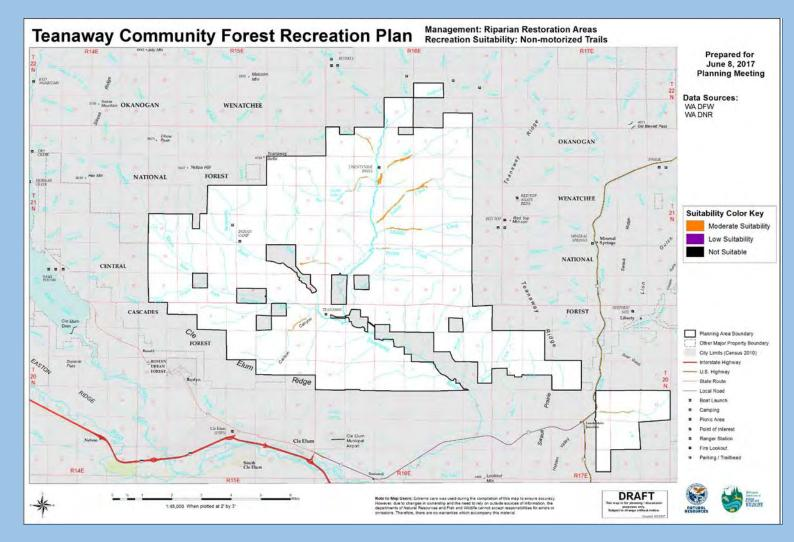






Riparian Restoration Areas:

Nonmotorized Trails



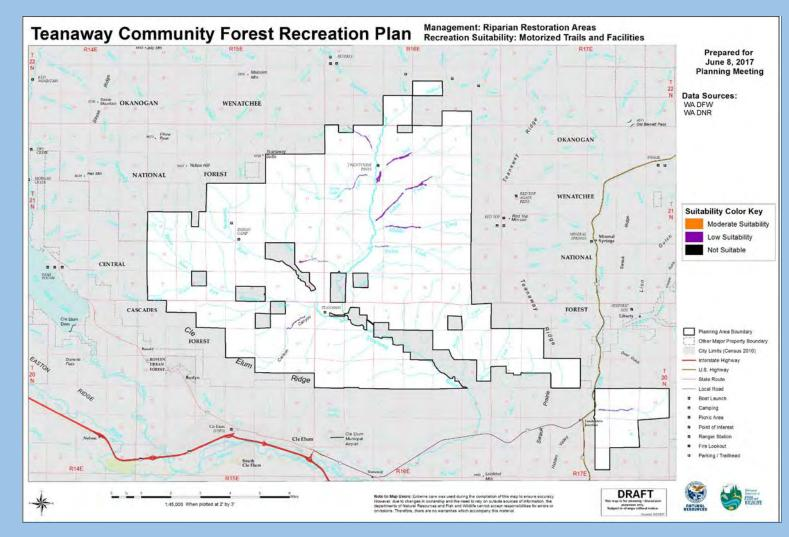






Riparian Restoration Areas:

Motorized Trails and Facilities







Cultural and Archeological Resources









Teanaway Recreation Plan - Management Suitability Matrix				
MANAGEMENT CRITERIA - LONG TERM CONSIDERATIONS				
	Non-Motorized Trails	Motorized Trails	Facilities	
Communication and Management Sites	Low Suitability within 300' Communication Sites Low Suitability within 200' Management Sites	Low Suitability within 300' Communication Sites Low Suitability within 200' Management Sites	Low Suitability within 1000' Communication Sites Low Suitability within 200' Management Sites	
Rock Sources (existing and future)	Not Suitable on site and within clearing limits Low Suitability within 500'	Not Suitable on site and within clearing limits Low Suitability within 500'	Not Suitable on or within clearing limits Low Suitability within 1000' if blasting occurs, management access, etc.	
Utility Easements	Low Suitability within Utility leased areas	Low Suitability within Utility leased areas	Low Suitability within Utility leased areas	
Land Adjacent to Other Properties	Low Suitability 200'	Low Suitability - 200' Forest Land Low Suitability - 900' Residential	Low Suitability 900'	
Wells and Water Sources	Consult with Municipality	Consult with Municipality	Consult with Municipality	
Riparian Restoration Areas	Moderate Suitability	Low Suitability	Low Suitability	
Cultural and Archeological Resources	Low Suitability	Low Suitability	Low Suitability	

Definitions

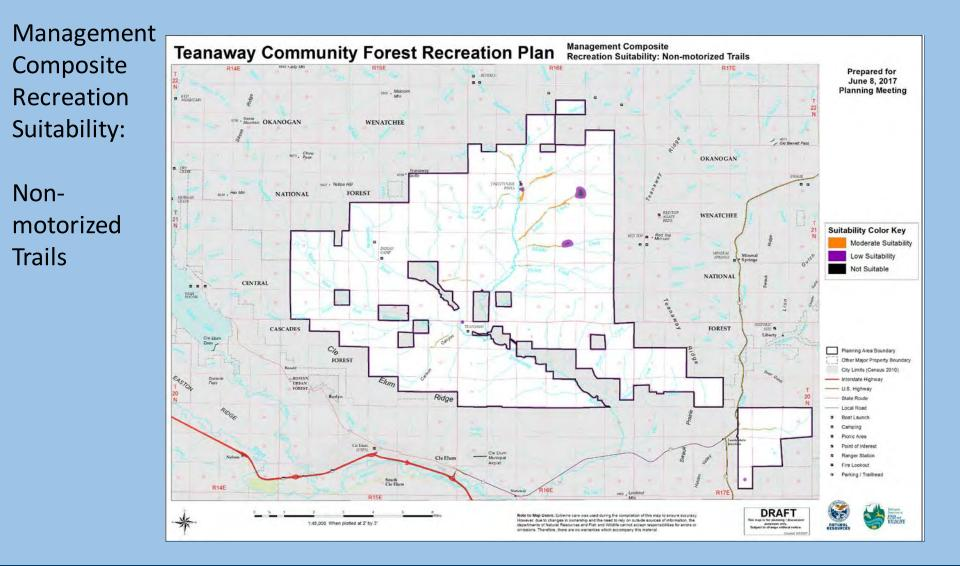
Low Suitability = Areas with long-term limiting factors. These primarily include social/political concerns and areas with leases/easements

Moderate Suitability= Areas where less mitigation and potential for for concern exists compared to low suitability







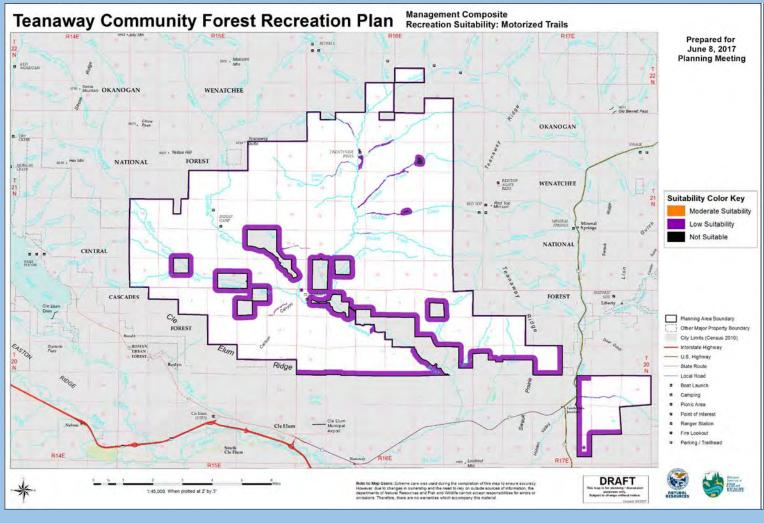






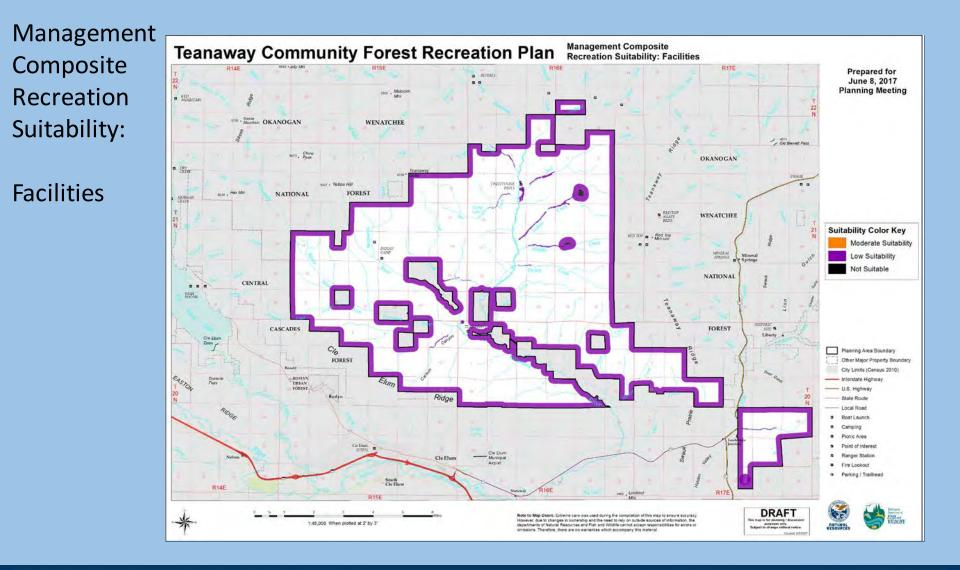


Motorized Trails



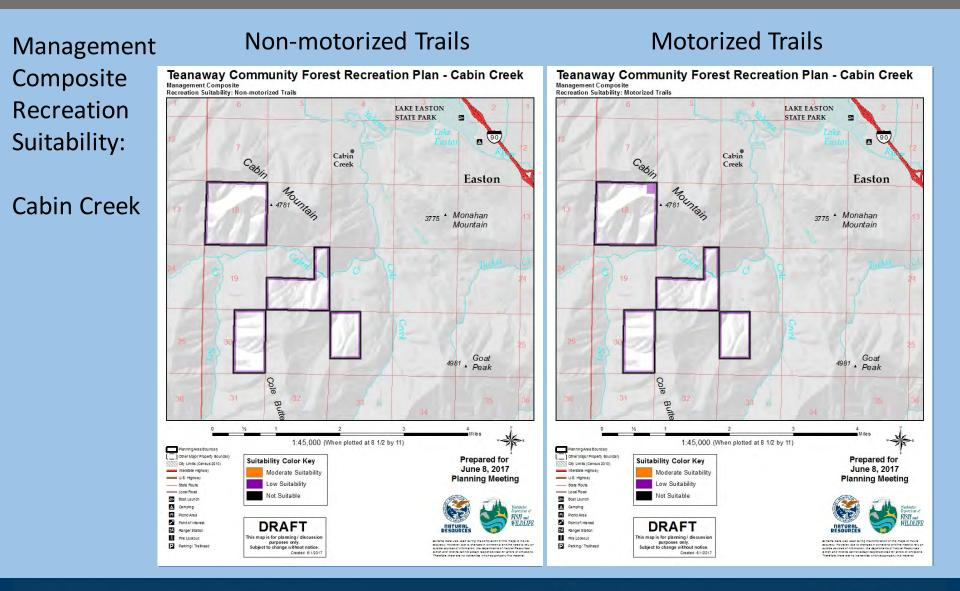












Teanaway Community Forest

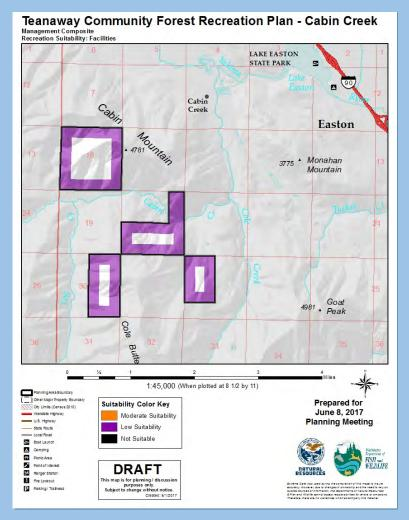




Management Composite Recreation Suitability:

Cabin Creek

Facilities



Teanaway Community Forest





Questions



